

# **A62 to Cooper Bridge Corridor Improvement Scheme**

**Public consultation results report** 

Consultation and Engagement Team

September 2021

## Contents

| 1. | Ex   | ecu   | tive summary 3                      |     |
|----|------|-------|-------------------------------------|-----|
| 2. | Ва   | ckg   | round information 4                 |     |
|    | 2.1. | Pre   | vious consultation in the area      | 4   |
|    | 2.2. | Ain   | ns of the latest plans              | 4   |
|    | 2.3. | Pre   | ferred Option                       | 5   |
| 3. | Me   | tho   | dology5                             |     |
| ,  | 3.1. | Pul   | olic consultation                   | 5   |
|    | 3.1  | .1.   | Key activities                      | 5   |
|    | 3.1  | .2.   | Promotion                           | 6   |
|    | 3.1  | .3.   | Inclusive approach                  | 6   |
| ,  | 3.2. | Ana   | alysis methodology                  | 6   |
|    | 3.2  | 2.1.  | Data cleansing                      | 6   |
|    | 3.2  | 2.2.  | Quantitative Data Analysis          | 7   |
|    | 3.2  | 2.3.  | Qualitative Data Analysis           | 7   |
| 4. | Su   | mm    | ary of results to the consultation7 |     |
|    | 4.1. | Re    | spondents                           | 7   |
|    | 4.2. | Su    | vey responses                       | 8   |
|    | 4.2  | 2.1.  | Travel habits                       | 8   |
|    | 4.2  | 2.2.  | Views on the proposals              | 12  |
|    | 4.2  | 2.3.  | Comments                            | 16  |
|    | 4.2  | 2.4.  | Optional questions                  | 21  |
|    | 4.3. | Em    | ail responses                       | 24  |
|    |      |       | estions and answers                 |     |
| Αŗ | pen  | dix A | A: Survey comments26                |     |
| _  | -    |       | B: Emails 57                        |     |
| -  | -    |       | C: Questions and answers84          |     |
| •  | •    |       | D: Paper survey 100                 |     |
| _  | -    |       | nore                                | 102 |

# 1. Executive summary

### **Background**

Congestion, long journey times and poor air quality are experienced along the A62 and A644 in the Cooper Bridge area. Through improvements, this area could support the creation of local jobs, relieve congestion, reduce journey times, and improve pedestrian and cycling accessibility.

#### **Public consultation**

Between 7<sup>th</sup> June and 18<sup>th</sup> July 2021, public consultation was undertaken to gather feedback on a preferred option and the perceived impact of this for car users, cyclists and walkers. Comments were also received as part of the consultation from bus users.

This consultation was planned and delivered by the West Yorkshire Combined Authority, in partnership with Kirklees Council and Calderdale Council.

People were asked to share their thoughts on the plans via a survey, which was hosted on a dedicated page on the <u>Your Voice digital engagement hub</u> and promoted via a range of channels, including social media, a press release, and emails to key stakeholders.

Overall, 367 surveys were completed, alongside a selection of email and Q&A correspondence.

#### **Travel habits**

- 82% (302 respondents) said they frequently travel through the area (once a week or more). 17% (62 respondents) use it less frequently.
- 4 out of 10 respondents felt their travel patterns have changed since the start of the pandemic, now travelling less than before.
- Most survey respondents stated they usually use a car (369 responses) compared to 111 responses for other modes of transport, including 71 responses for active travel options (multiple choice question).

### Views on the proposals

The **existing conditions** for car users, cyclists and walkers were generally viewed poorly. Respondents' views were much more positive overall when considering the impact of the **proposed improvements** for car users, cyclists and walkers:



#### **Comments**

226 additional comments were provided. Many of these were detailed, thoughtful comments which help highlight the strength of feeling around the proposals and their impact on residential life and public travel in this area. This report contains a summary of the feedback received on the proposals.

# 2. Background information

# 2.1. Previous consultation in the area

Congestion, long journey times and poor air quality are experienced along the A62 and A644 in the Cooper Bridge area.

Kirklees Council, in partnership with the West Yorkshire Combined Authority and Calderdale Council, has previously explored a number of options to address these issues.

In December 2018 / January 2019, Kirklees Council asked the public for their views on plans to relieve congestion in the Cooper Bridge area by constructing a new link road between the A62 and A644 (Wakefield Road).

Whilst there was support for those proposals, there were also concerns raised about some elements of the designs and the wider environmental impacts of the plans. Additionally, since then Kirklees Council has declared a climate emergency putting an even greater focus on the environmental impact of any plans.

Designs have been reviewed to best balance these issues and address the transport problems in this location.

This has included considering new options which do not provide a link road, but instead include making improvements to the existing network to reduce congestion whilst minimising the environmental impacts.

# 2.2. Aims of the latest plans

The A62 and A644 have been identified as key routes which, through improvements, could support the creation of jobs and housing growth in the area, relieve congestion, reduce journey times for general traffic, and improve pedestrian and cycling accessibility.

Kirklees Council, in partnership with the West Yorkshire Combined Authority and Calderdale Council, has considered four options aimed at enhancing the existing network at Cooper Bridge and Bradley junctions to improve journey times and reliability along the A62 and A644 routes.

The plans aim to:

- relieve congestion and improve journey times and reliability
- support economic and housing growth
- improve road safety
- improve pedestrian and cyclist facilities to encourage more use
- support the improvement of air quality

## 2.3. Preferred Option

To help identify a preferred option, four potential options were assessed and the likely effects of these were considered. This assessment helped with understanding how the different options might improve journey times and impact the local environment, and led to the selection of a preferred option.

The four options considered were similar due to the physical constraints in the area. The preferred option includes a number of interventions that were included in all options, these include:

- widening of the A62 Leeds Road between Bradley junction and Oak Road
- widening of Colne Bridge Road on the approach to Bradley junction
- widening of the A644 Wakefield Road on the approach to M62 junction 25
- improving signal timings and changes to lane markings and permitted movements at Bradley junction
- changing Oak Road to one-way
- improving pedestrian and cycle facilities throughout, including new signalcontrolled crossings and segregated cycle facilities on Leeds Road, Oak Road, Cooper Bridge Road and at Cooper Bridge junction

In addition to the above changes, the preferred option also includes:

- creating a new three-armed roundabout at Cooper Bridge junction with dedicated left turn links
- new landscaped areas and sustainable drainage systems
- widening of Cooper Bridge Road between Bradley and Cooper Bridge junctions to provide two lanes of traffic in each direction

# 3. Methodology

### 3.1. Public consultation

# 3.1.1. Key activities

From 7th June to 18th July 2021, members of the public were invited to provide their feedback via a survey. 367 surveys were completed in the consultation period.

An overview of the scheme, which included plans of the preferred option and discounted options, and the survey were made available to the public on the Your Voice digital engagement hub, <a href="www.yourvoice.westyorks-ca.gov.uk/">www.yourvoice.westyorks-ca.gov.uk/</a>.

Due to current restrictions imposed by the COVID-19 pandemic there was no face-to-face engagement opportunities, however a virtual event was hosted at 5.30pm on 23 June 2021 on YouTube, where viewers were able to hear a presentation from the project team and ask questions via the online chat function. For those unable to attend, the video was available to watch later on Kirklees Council's YouTube channel.

The Your Voice site also hosted a Question & Answer tool (Q&A) which allowed participants to submit any queries for the project team to respond to. To ensure

compliance with the GDPR, responses were either sent privately or made public depending on the nature of the query and the information provided within it.

Responses were also accepted via email to the dedicated address; yourvoice@westyorks-ca.gov.uk

### 3.1.2. Promotion

The consultation was promoted widely on a range of channels, including social media, a press release, and emails to key stakeholders.

Leaflets containing the details of the consultation and maps were also created and distributed to residents and businesses along the route and shared on the <u>dedicated</u> Your Voice page.

Real-time messages and posters were also displayed on bus shelters along the route, and Variable Messaging Sign (VMS) roadside displays were in position for the duration of the consultation period.

## 3.1.3. Inclusive approach

The term 'seldom-heard groups' refers to under-represented people who are typically harder to reach, or rarely have the same opportunities to express themselves as other stakeholders. Due to multiple barriers affecting access to and the use of public services, often the views of these groups are underrepresented.

Many factors can contribute to people who use services being seldom heard, including disability, geographical or digital isolation, ethnicity or cultural barriers, mental health, sexuality or other reasons.

It is key that efforts are made to connect and communicate with these groups, helping to facilitate better participation and ensuring that the consultation be as accessible and inclusive as possible.

Utilising local knowledge from district councils, seldom-heard groups along with other stakeholders were identified, and communications sent to key contacts signposting the consultation materials and offering the opportunity to engage directly. It was also requested that those contacts circulate the information supplied to their wider networks.

In order to support those who are digitally disengaged, a freepost address was supplied for letters, along with a dedicated telephone number, printed leaflets and posters, articles in local newspapers and paper versions of materials upon request.

# 3.2. Analysis methodology

### 3.2.1. Data cleansing

Before analysis commenced the raw dataset was cleaned to ensure that any test responses, blank responses, and duplicates were removed.

### 3.2.2. Quantitative Data Analysis

The quantitative responses from the survey were analysed using standard frequency counts and percentages.

### 3.2.3. Qualitative Data Analysis

The survey contained four open ended questions, two of those being 'other' options and one space for them to elaborate on a previous closed question if they chose to. The fourth open ended question allowed space for the respondent to make any further comments they wished.

Analysis of this type of free text qualitative data is commonly undertaken using thematic coding. This process involves the identification of themes that are present throughout the dataset and the assignment of responses, or elements of responses, to these themes. Comments relating to each theme are then grouped together and counted which allows the most common themes to emerge, thus aiding a deeper understanding of respondents' feelings and thoughts regarding the proposals.

# 4. Summary of results to the consultation

# 4.1. Respondents

A total of 424 responses or comments were received during the consultation period from three different sources:

- Survey responses: 367
- Emails: 21 sets of email correspondence
- Questions or comments on the Q&A sections on Your Voice page: 36 questions posed.

The consultation information and materials, including the survey and Q&A, were hosted on Your Voice webpage (<a href="www.yourvoice.westyorks-ca.gov.uk/cooperbridge">www.yourvoice.westyorks-ca.gov.uk/cooperbridge</a>) which was the main source of information for people interested in the consultation.

Your Voice website categorises its visitors into three categories:

- Aware participants, counting all visitors who viewed at least one page,
- Informed participants, referring to those who took an action on the page such as downloading a document,
- Engaged participants, those who participated in the survey or submitted a question via the Q&A tool.

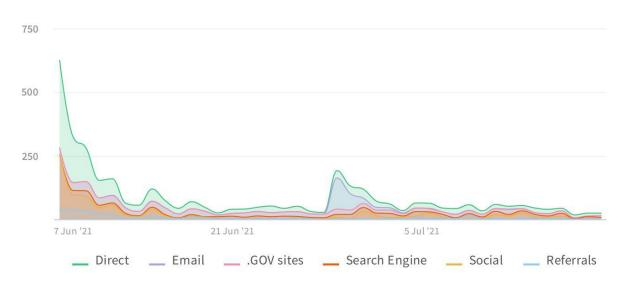
According to Your Voice data, during the consultation period there were 2740 unique visits to the Your Voice webpage, which represents the number of 'aware' participants who visited at least one page of the A62 to Cooper Bridge Corridor Improvement Scheme consultation page. Of these, two-thirds were 'informed' participants (1845 participants), with common actions including downloading a document (1494 participants), viewing an image (486 participants) and/or viewing multiple project pages (1469 participants).

403 visitors were classed as engaged, which means that they participated in the survey or asked a question.

Visitors came from a number of channels, with the majority being directed from a Kirklees Council webpage (656 visitors), followed by people using links from social media platforms (737 visitors). Other visitors were referred to the consultation page from a range of sources such as local press websites, mobile applications and other indirect sources or directed from search engines (such as Google, Bing, etc)

# Visits by Channel

Your Voice from 07 Jun'21 to 18 Jul'21



Number of visits over time to www.yourvoice.westyorks-ca.gov.uk/cooperbridge split by channel.

# 4.2. Survey responses

A total of 367 surveys were completed during the consultation period.

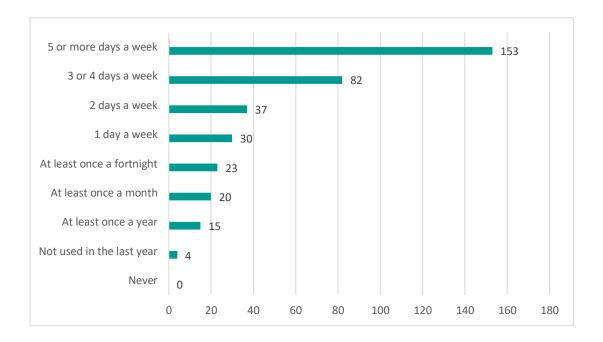
Any quotes or comments presented in this report have been copied verbatim from their source and have not been altered, updated or amended.

### 4.2.1. Travel habits

Respondents were asked questions to provide some background about how often, and why they travel in the area, along with the key modes of transport they use.

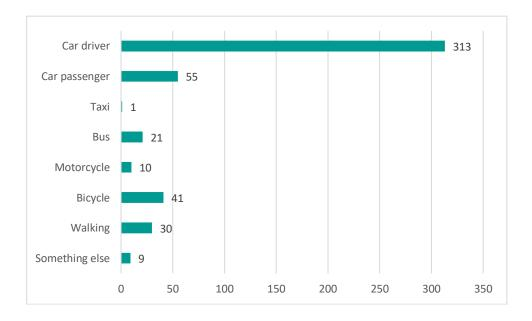
Responses below indicate that the majority of survey respondents live locally, use the corridor frequently, travelling by car. Unsurprisingly, many indicated that they are travelling less frequently due to the pandemic.

# 1. Before the COVID-19 pandemic how often did you travel through the Cooper Bridge area? (364 responses)



As demonstrated above, 82% (302 respondents) said they frequently travel through the Cooper Bridge area (once a week or more). 17% (n=62) use it less frequently.

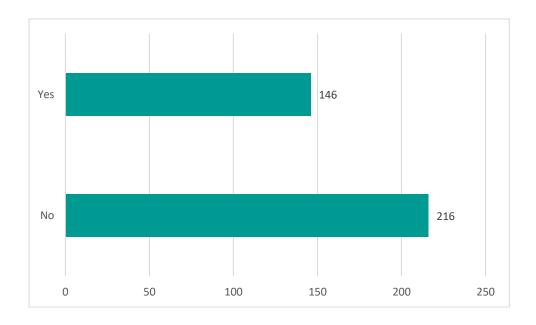
 When you travelled through the Cooper Bridge area, what was your usual mode of transport? (363 responses)
 Respondents were able to choose up to three options.



Bearing in mind that respondents could select multiple options here, most survey respondents appear to usually use a car (369 responses) compared to 111 responses for other modes of transport.

Of these, 71 responses were received for active travel options.

# 3. Since the start of the COVID-19 pandemic have your travel patterns changed? (362 responses)



Mixed results were received here, with 4 out of 10 respondents feeling their travel patterns have changed.

Those respondents that chose Yes, their travel patterns have changed, were asked to explain their answer.

Comments received here generally noted that the respondent was travelling less now than pre-pandemic. Many explained this is because they now work from home either all or part of the time, and no longer need to commute, or commute less frequently.

Others noted various other reasons for reduced travel such as recent retirement, student courses moving online, self-employed respondents having less work on, leisure opportunities being reduced (e.g. sports matches cancelled), and being unable to visit friends and family due to restrictions.

Some mentioned that they were making fewer journeys more generally, including fewer trips to the shops as they now shop more locally or online.

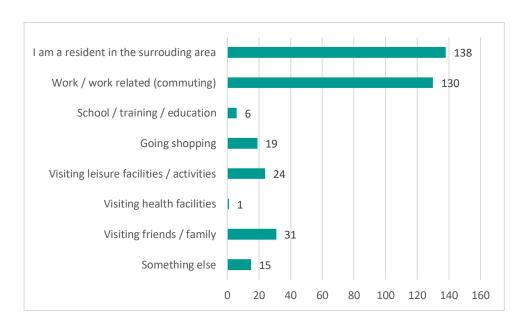
Some respondents commented they were giving greater consideration to journey planning by choosing to make one trip for multiple reasons rather than multiple trips.

Some noted changes specific to modes of transport, e.g. walking or cycling more, and spending less time on public transport.

While the majority talked of greatly reduced travel, some did note that they are now beginning to travel more, due to changes in their circumstances (such as returning to offices or starting a new job) and some expect to return to prepandemic travel habits.

A full list of comments is included in Appendix A.

# 4. What is your main reason for travelling through the Cooper Bridge area? (364 responses)



Living in the area, and travel for work related purposes, were by far the most prevalent responses here.

Those respondents that selected Something else as their main reason, were asked to explain their answer.

Answers here included travelling for work (e.g. delivering goods), travelling to specific destinations e.g. Brighouse, travelling for childcare or to fulfil caring duties, and generally passing through the area.

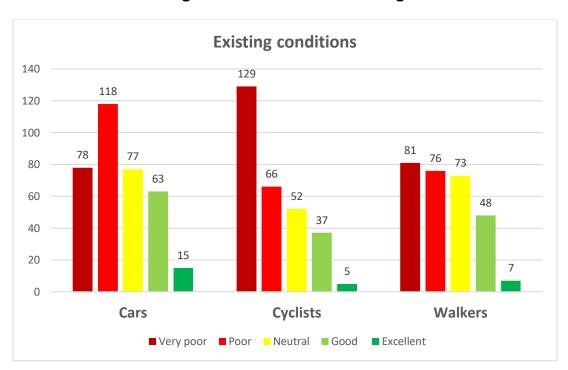
A full list of responses in included in Appendix A.

# 4.2.2. Views on the proposals

Respondents were then asked for their views on the proposals. This was achieved by asking them to rate the existing conditions, for both cars, cyclists and walkers, followed by asking them to rate the proposed improvements for the same modes of transport.

'Don't know' responses have been excluded from the charts for ease of understanding and comparison.

### Please rate the existing conditions for the following:



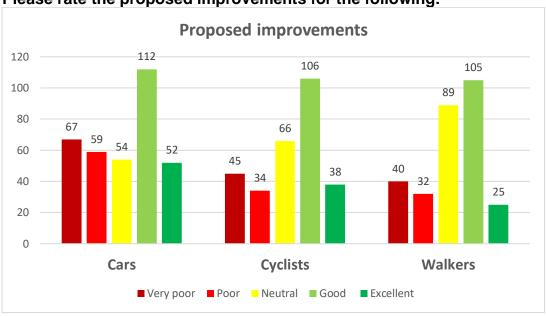
|                 | Cars  | Cyclists | Walkers |
|-----------------|-------|----------|---------|
|                 | 54%   | 56%      | 45%     |
| Net negative    | n=196 | n=195    | n=157   |
|                 | 21%   | 15%      | 21%     |
| Neutral         | n=77  | n=52     | n=73    |
|                 | 21%   | 12%      | 16%     |
| Net positive    | n=78  | n=42     | n=55    |
|                 | 3%    | 17%      | 18%     |
| Don't know      | n=9   | n=58     | n=63    |
|                 |       |          |         |
| Total responses | n=360 | n=347    | n=348   |

Please note that due to rounding, total percentages may not always be 100%.

Of those that felt able to provide a positive or negative response (excluding neutral and don't know responses), a negative rating about the existing conditions was most common.

However, respondents felt slightly more positive in relation to cars and walkers, than for cyclists.





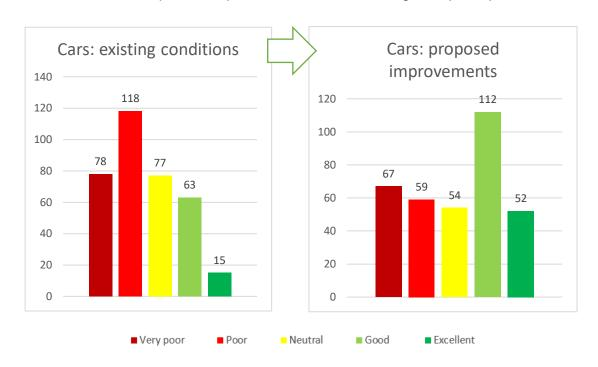
|                 | Cars  | Cyclists | Walkers |
|-----------------|-------|----------|---------|
|                 | 35%   | 23%      | 21%     |
| Net negative    | n=126 | n=79     | n=72    |
|                 | 15%   | 19%      | 25%     |
| Neutral         | n=54  | n=66     | n=89    |
|                 | 45%   | 41%      | 37%     |
| Net positive    | n=164 | n=144    | n=130   |
|                 | 5%    | 17%      | 17%     |
| Don't know      | n=19  | n=61     | n=60    |
|                 |       |          |         |
| Total responses | n=363 | n=350    | n=351   |

Please note that due to rounding, total percentages may not always be 100%.

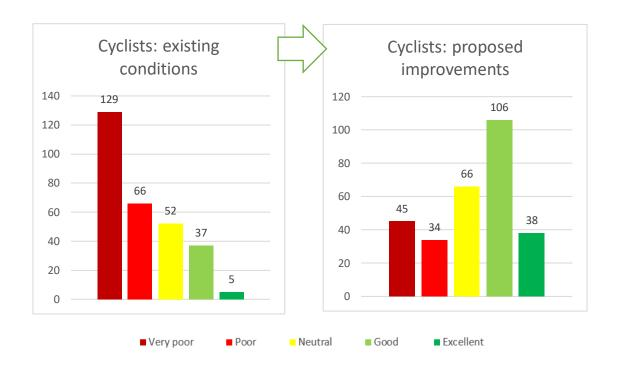
Respondents' views were much more positive overall when answering about the impact of the proposed improvements for car users, cyclists and walkers.

Results demonstrate the balance has shifted towards the majority feeling positively, though for cars this is less marked.

When displayed as a 'before and after' type comparison, results demonstrate an overall increase in positive opinion and decreased negative perception:







#### **Bus users**

The proposed improvements did not include changes specific to bus users, with space constraints preventing the inclusion of a dedicated bus lane throughout the extent of the scheme.

The specific impact on bus users was not asked about as part of the consultation, though all respondents, including bus users, were able to feedback on the existing conditions and proposed improvements.

The scheme aims to improve journey times along the corridor, and it is expected that bus services will benefit from the journey time savings delivered by the scheme.

Of the 367 surveys completed, 21 respondents selected bus as one of their usual modes of transport through the Cooper Bridge area. (Respondents were able to choose up to three options).

As part of the additional comments received, a small number included bus specific comments, listed below:

- How does this plan support bus travel?
- One idea is the bus lane from around Brooklands could be used as an extra lane at certain times for turning on to that road like they use on motor ways but again your expecting people to park else where.
- Provide better bus links for Bradley.
- These proposals don't discourage car use at all. Where are the bus lanes?
- Why no bus lanes planned. This route would be brilliant for express bus services.

- Even though this is a major transport route there's no reason you can't create bus or taxi lanes.
- The proposed alterations look viable maybe a seperate lane is needed for bus services to Dews Hudds and a poss direct link rd for trucks.
- Why is there no consideration of bus uses in these plans and this survey?
- Would be good to consider allowing electric cars in bus lanes.
- The area is very busy with traffic making walking and cycling pretty unappealing, noise pollution, roaring traffic resulting in safety issues, traffic fumes, its just not good, even waiting at the bus stop is particularly unpleasant
- How are large vehicles, lorries and buses supposed to turn left into Oak Road, if they cannot turn left onto Bradley Road from the Road/Bradley Junction.
- As a resident on Oak Road I totally object to the proposed improvement scheme, it will bring much more traffic including buses and wagons on Oak road...
- Maybe actively encourage more people back on to railways and buses and away from cars now covid has dropped.
- Please restart the plan with completely new roads from Mirflield, Bradley and Leeds Road that create a free-flow system away from Cooper Bridge junction so it can be redeveloped for cyclists, walker's and buses ONLY.

### 4.2.3. Comments

Respondents were provided with an open text box for any additional comments they wished to make at this stage.

226 respondents provided a comment; 62% of all survey completions.

Below is a summary of some key themes emerging from the comments, with illustrative quotes, followed by a tally table of themes.

Many comments received feature views opposing particular aspects of the proposals. This demonstrates strength of feeling here, and can to some extent be expected as those that choose to leave an optional comment tend to be those respondents with a stronger opinion.

The proposed changes at Bradley Road were generally viewed poorly:

'The 2 lanes of road to go up Bradley Road from Bradley junction have never in my 10 years of living in Bradley impacted the amount of traffic trying to go towards Huddersfield and created additional congestion so I can't see what possible benefit this would have to alleviating traffic issues; it just moves it further up Leeds Road.'

The impact of the Oak Road and Bradley Road proposals, particularly for residents, was noted, with additional traffic here seen as particularly problematic:

'Currently there are two lanes of queueing traffic to turn up Bradley road and, at busy periods, they are regularly both full. To funnel all that traffic along a small road sandwiched between a residential street (with no off street parking for residents) and a children's playground is madness'

'My husband is a lorry driver and feels that manoeuvring an articulated lorry on oak road due to visibility and space will be dangerous for drivers and residents especially in peak traffic.'

'Parking is already at a premium and sometimes we have to park streets away and walk back to our houses... I work shifts and sometimes this means late at night I'm walking home alone as I have no option'

Some commented that the proposals do not go far enough to support tackling climate change, with the inclusion of additional lanes potentially leading to an increase in the number of cars using the road.

'Adding more capacity for cars will encourage driving and increase congestion, pollution, and climate change. We need fewer cars not more. Instead, you should remove road capacity and increase space for walking cycling and public transport'

'Please fix the flooding under Cooper Bridge, two lanes each way, sort out the roundabout but please leave the Bradley Junction alone, it's the best and possibly most cost effective solution to a complex junction – plant more trees if you can'

'The scheme should not go ahead in its current design as it does nothing to decarbonise transport by increasing public transport use...'

There was also some disparity in opinion between car users and those wanting to travel more sustainably, with both groups feeling the proposals benefit other types of road user:

'Don't see many cyclists on this route on a regular basis. Feel the provision of the proposed cycling facilities are a waste of resources considering the amount of usage.'

'I don't feel safe cycling on here as it is and I don't think your improvements would make me feel safer. Kinda feels cyclists are an after thought to your plans. The road works well for cars as it is.'

Some chose to mention wider issues such as the potential for this scheme to impact on surrounding areas, namely Flockton and Midgley:

'I reside in Flockton village and the traffic problems are well documented ,in my opinion this scheme will only make the situation in Flockton worse'

Others commented that in their opinion the proposals don't go far enough and that more intervention is needed to make a real difference to congestion in the area.

A general sense of dissatisfaction was apparent for some respondents, e.g. that the proposals would not be achieved, delivered at pace, or were not cost-effective:

'I understand that this scheme will reduce journey times by 3 minutes only. Is it worth the expense and climate impact?'

# Some respondents made positive comments about wanting the improvements to go ahead.

This includes both general comments and on specific aspects of the proposals:

'Finally a sensible, affordable and realistic proposal that recognises simply taking left turners out of the Cooper Bridge roundabout will make a massive difference to traffic flows.'

'So many junctions can be improved by allowing left turning traffic to continue. Good to see that here.'

'Great improvement on original schemes. Far less damage to the environment.'

"...the proposal of creating two lanes on Wakefield Road towards Dewsbury near the scrapyard is a very sensible idea, as traffic currently always backs up a long way from Cooper Bridge"

'The proposed plans look good and will aid congestion. It may cause disruption for a period of a few years whilst it is being completed so a well organised road work plan will be required'

'The changes look like exactly the sort of thing we need to make it safe - particularly in allowing crossing and getting over to the right hand turn to mirfield- and encourage less confident cyclists and pedestrians to make their journeys in a more sustainable way.'

'Don't talk a good job, just get on with it...'

**Some comments took a more neutral or balanced standpoint.** These can loosely be divided into further suggestions to enhance the scheme, and more general pragmatic commentary on the area, local development, and the impact of the proposed changes.

'Business parks have been developed along Bradley Road with the consequent increase in traffic from Cooper Bridge - few people working on this site live locally. The housing development just proposed at Villa Farm, and the hundreds of houses planned at Bradley golf course will add considerably to the traffic travelling up and down Bradley Road throughout the day.'

'The improvements should be linked to improving the current situation, and not be used to facilitate the building of even more houses at Bradley.'

Some detailed suggestions were made around improving the safety offer for cyclists:

'Looking at the plans if I'm cycling from Huddersfield to Mirfield I have to turn right here where the steakhouse is. This means using your segregated cycle lane, repeatedly stopping or dismounting... and then how am I supposed to get across this carriageway to ravensthorpe direction'

- "... Cyclists need to be able to get to mirfield in the right hand lane at the roundabout..."
- "...the canal path, which I think could be a better way for cyclists into Huddersfield, but would need a bit of surface and lane improvement to make it safe for everyone."

Other suggestions included both large scale and wide ranging additions such as building a new motorway junction, amending traffic light sequencing, through to smaller interventions like reducing on street parking at Marstons chicken shop:

- "...either add a road off M62 J25 roundabout going towards Bradley, possibly the roundabout next to Villa Farm Shop that leads down left passing the Asda to Huddersfield. Alternatively a new Junction off the M62 leading to Bradley and the Stadium"
- "...i've noticed when on the few occasions the traffic lights are not in operation the flow of traffic is a better and free flowlng .No artic's stuck trying to go around the roundabout and getting stopped with the traffic lights at red"

'My suggestion would by to stop vehicles parking along the road by Marstons chicken shop as this is the bottleneck for the entire junction.'

Please note that due to the variety and depth of comments received, the tally does not correspond with the total number of comments received; some comments were coded against multiple themes.

A full list of comments received is provided in Appendix A.

| Comment theme   | Tally |
|---|-------|
|   |       |
| Positive:   |       |
| General comment in overall favour   | 26    |
| <ul> <li>Any change to current situation is welcomed / 'better than nothing'</li> </ul> | 3     |
| Positive about increase in lanes  | 2     |
| Positive about roundabout plans   | 3     |
| · General improvement is needed (dirty, smelly, polluted)                               | 2     |
| Should reduce congestion/pollution  | 3     |
| · Glad that the link road proposal has been removed                                     | 1     |
| · Seems sensible, affordable, realistic   | 1     |
| Hope it starts soon / just do it  | 4     |
| · Will be an inconvenience while work being done  | 2     |

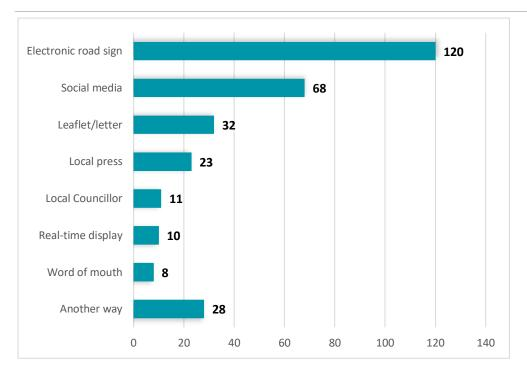
| Better for the safety of cyclists/walkers                          | 1   |
|--|-----|
| Proposals will help with future Leeds Road development             | 1   |
| Neutral:   |     |
| · General comment:   |     |
| Benefits this area but by moving the                               | 3   |
| congestion elsewhere   |     |
| Benefits cyclists/walkers at detriment of car                      | 3   |
| users  |     |
| <ul> <li>Need to respect local heritage – architecture,</li> </ul> | 1   |
| greenspace   |     |
| Need to encourage people back onto public                          | 1   |
| transport  |     |
| ○ I don't know / ask the experts                                   | 1   |
| Suggestions:   |     |
| <ul> <li>Amend traffic light sequencing (at peak times,</li> </ul> | 6   |
| for flow, to reduce accidents)                                     |     |
| <ul> <li>Intervene at Marstons chicken shop – on stree</li> </ul>  | t 6 |
| parking here is dangerous / causes congestion                      |     |
| Go further with cycle lane proposal – improve /                    |     |
| extend traffic free routes by river/canal, not jus                 |     |
| junctions  |     |
| Add a flyover - Cooper Bridge/Leeds Road                           | 2   |
| <ul> <li>Add new motorway junction between J24 and</li> </ul>      | 4   |
| J25 / westbound at J23   |     |
| <ul> <li>Add relief road parallel to M62 from J25 to</li> </ul>    | 1   |
| Bradley Bar  |     |
| <ul> <li>Dual carriageway from M62 to Cooper Bridge</li> </ul>     | 3   |
| <ul> <li>Add one way gyratory at Leeds Road/Oak</li> </ul>         | 1   |
| Road/Bradley Lane  |     |
| <ul> <li>More speed control in place</li> </ul>                    | 3   |
| (cameras/congestion charge)  |     |
| Negative:  |     |
| General comment on negative impact to residents –                  | 11  |
| more traffic where I live, no parking, lengthier journeys,         |     |
| impact on quality of life, house values                            |     |
| Problem too large - will never be enough capacity on               | 4   |
| these roads  |     |
| Against the Oak Road /Bradley Road proposal:                       |     |
| <ul> <li>Negative impact on residents' quality of life,</li> </ul> | 38  |
| parking, children's safety, property values                        |     |
| <ul> <li>Unsuitability for HGVs/increased traffic</li> </ul>       | 28  |
| <ul> <li>Won't reduce Leeds Road congestion</li> </ul>             | 14  |
| Incompatibility with climate emergency:                            | 4   |
| More capacity will increase car use, noise and                     | 15  |
| air pollution  |     |
| Need to tackle flooding  | 3   |
| Plant more trees/don't remove them                                 | 5   |
| Proposals biased towards car users/ won't increase                 | 13  |
| walkers/public transport users                                     |     |
| Proposals biased towards cyclists                                  | 2   |
|  |     |

| <ul> <li>Shared space is not safe for cyclists/walkers, lack of<br/>consideration for cyclists/walkers</li> </ul>  | 10 |
|--|----|
| <ul> <li>Changes/increased lanes will lead to confusion/erratic driving</li> </ul>   | 3  |
| · Proposals don't go far enough:   |    |
| <ul><li>for cyclists/walkers</li></ul>   | 4  |
| <ul> <li>For bus users</li> </ul>  | 4  |
| <ul> <li>Won't make a difference</li> </ul>  | 8  |
| <ul> <li>Missed opportunity to make a difference /<br/>original proposals were better</li> </ul>   | 11 |
| <ul> <li>Need greater reduction in congestion to<br/>improve air quality</li> </ul>  | 1  |
| Comments beyond the scope of proposals:  |    |
| <ul> <li>Don't go ahead with further housing/business development</li> </ul>   | 7  |
| <ul> <li>Impact on Flockton/Midgley – consider knock<br/>on effects, needs to work with Flockton<br/>bypass/ will lead to more traffic in this area</li> </ul> | 13 |
| · Dissatisfaction with performance of authorities:   |    |
| <ul> <li>Won't be achieved/on time</li> </ul>  | 5  |
| <ul> <li>Short term fix</li> </ul>   | 4  |
| <ul> <li>Not cost effective/waste of money</li> </ul>  | 10 |
| <ul> <li>You don't listen/care</li> </ul>  | 3  |

# 4.2.4. Optional questions

### 1. How did you find out about this consultation? (318 responses)

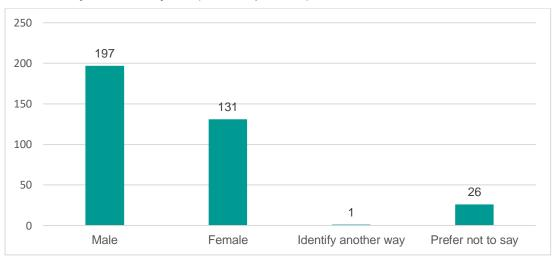
This was an open text question for respondents to answer in their own words. Responses have been coded below, to give an indication of key sources:



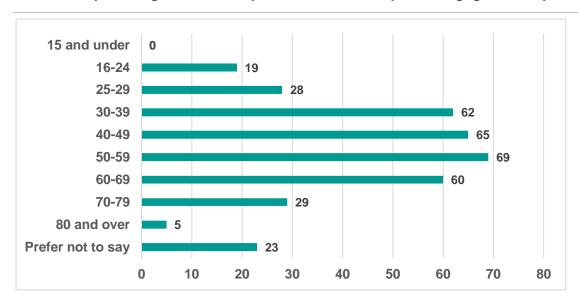
Other ways people found out about this consultation: via poster, email from various sources, LinkedIn, via Google search etc.

### **Equality monitoring data**

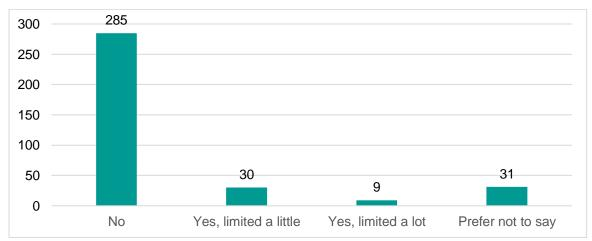
### 1. Do you identify as (355 responses)

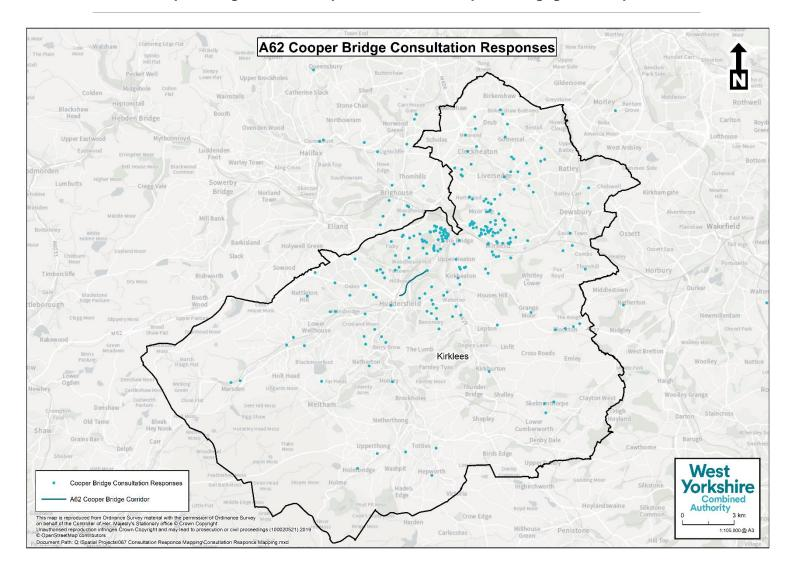


2. Which age category do you fall within? (360 responses)



# 3. Are your day-to-day activities limited because of a health problem or disability which has lasted, or is expected to last, at least 12 months? (355 responses)





# 4.3. Email responses

An email address was publicised during the consultation period as an additional mechanism by which members of the public, groups or businesses, could feedback or contact the project team. Two email address were included: <a href="major.transport@kirklees.gov.uk">major.transport@kirklees.gov.uk</a> and <a href="major.yourvoice@westyorks-ca.gov.uk">yourvoice@westyorks-ca.gov.uk</a>.

Comments were collected, with questions receiving a response from the project team. 21 sets of email correspondence were received during the consultation. These were from individuals, stakeholders and representatives of residents and community groups.

Emails received covered a variety of concerns and questions. Many from local residents sought to explain their personal concerns regarding the impact of the proposals on their parking, neighbourhood, or driving experience. Emails from residents of the Oak Road area shared their experience and concerns, and some asked for reassurance that residential parking would be given more thought.

Some wished to make specific suggestions such as to cycle path routes, additional lanes etc. Some requested clarification on the plans to help them better understand the preferred option, or on the data used to inform the proposals.

Emails from stakeholders included local businesses, groups with an environmental interest, specific interest in cycling and active travel, and utilities. Some provided very specific in depth feedback, while others noted the need for ongoing dialogue and clarification as the scheme develops.

The full list of emails can be found in Appendix B.

### 4.4. Questions and answers

Q&A is a tool function on the Your Voice website to enable respondents to engage on a project by asking questions within the website to receive an answer. Each question was provided to a member of the project team to provide an answer. The Q&A section was supplemented by a frequently asked question (FAQ) section on the Your Voice site, which presented information around technical aspects of the scheme for public reference.

36 questions were received throughout the consultation period. Questions received a public response from the project team. In some instances information posted was not a question, therefore no answer could be provided, and instead the information was collated to be included in the wider consultation analysis. The full list of questions and answers can be found in Appendix C.

# **Appendix A: Survey comments**

Redacted: Any information that could potentially identify an individual has been redacted from the content of this report to retain anonymity, and best practice data handling in line with our privacy statement.

Redacted information includes names, addresses and contact information. Where this information is relevant or necessary for a timely response to have been provided (emails), this information has been given freely, however redacted for the purposes of this report only.

Please also note that these comments have been copied verbatim from their source and have not been altered, updated, or amended.

### Any further comments:

- There are very few walkers down there as can only walk to the motorway, so lets not kid ourselves that more people will walk if better pavements.
- The new proposed plan looks lovely. I like the ideas of the slip roads for the motorway and for traffic coming out of mirfield: I believe the motorway slip road would help ease congestion coming from Leeds road.
- Cannot see anything to relieve congestion on the A62 from Liversedge at the junction of A644.
- You need to tackle the regular flooding at this location. It would also benefit from a dedicated Mway junction taking traffic off priory to J24 to access Elland tailbacks to Junction 24 a major hazard when on M62 this is a short term fix which is not cost effective as a result and would cope with local traffic only Ravens Thorpe to Mirlfield another more pressing problem as so stop start everyone avoids the area which will effect the local economy. How does this plan support bus travel?
- Really like the proposals! A junction that has been crying out for improvement for years - especially now with the new commercial and residential developments up Leeds Road in Mirfield
- It looks good. It'll be a nightmare while it's being done but short term pain for long term gain. I say crack on.
- The main reason for the 'poor' rating for cycling is the lack of consideration for cyclists at junctions and roundabouts in the existing layout. When I have cycled here I have usually stopped at the bridge, as the roundabout and roads off it are unfriendly. The proposal appears to improve this.
- Something needs doing so this is better than nothing
- Leeds Road traffic turning right up Bradley Road Note: At present Bradley Road is designed, and built for heavy traffic, with a good distance between Bradley Road and the houses, your proposal will bring heavy traffic closer to the houses, children's gardens (at one side of the road) & children's play areas (at the other side of the road) Please, Please reconsider diverting heavy traffic from (the main) Bradley Road, along a residential side street BEFORE my friends, family, and /or neighbours children are killed or seriously injured Who will be responsible for the house foundations collapsing?

- Still dangerous for pedestrians and cyclists, doesn't solve issues on Bradley road, especially with the planned housing development on golf course. Doesn't address climate change.
- The area is.not fit for purpose and doesn't have the capacity for the traffic passing through. And I doubt it ever will. A new junction off the m62 between junct 24 and 25 combined with a new bypass to decrease travel from the M1 to m62 through a644 is the only way forward.
- Based on your previous performance on WYCA projects there is no chance of you
  achieving the 2024 start date. Network Rail will stuff you all the way they wont allow
  their railway to be closed while you widen the road, better get those Christmas
  possessions booked now.
- The planned improvement will cause more traffic through my village
- While the two way segregated cycle lanes are welcomed they don't actually lead anywhere other than to junctions. They should be viewed as a start and extended.
- Where is traffic being diverted through??? What about Flockton WF4 we need a bypass, lack of pavements, speeding traffic, always congestion. Nowhere for emergency blue light service to get through, dangerous speeding traffic, not a thought for residents, let alone cycling, parents walking children to and from schools. Traffic does not stop at the zebra crossing either, you take your life into your hands just trying to cross the road, children, elderly, impaired vision, disability impaired, DANGEROUS BARNSLEY ROAD FLOCKTON WF4. MANY ACCIDENTS WE DON'T NEED ANYMORE, ONE YOUNG GIRL LOST HER LIFE ON BARNSLEY ROAD FLOCKTON, LEAVING 2 CHILDREN WITHOUT A MUMMY! KIRKLEES, KIRKLEES,KIRKLEES, KIRKLEES, KIRKLEES LISTEN TO THE RESIDENTS AND STOP YOUR BOYS SCRATCHING BACK uncaring about Flockton residents, air pollution due to amount of traffic. Stop you're back handers by which ever means you can.
- What effect are these improvements expected to have on the B6118, and subsequent impact on traffic using the A637 through Flockton? Kirklees Council have previously indicated that any major road improvements at the eastern end of the village would result in more traffic using the B6118, and therefore would not be advisable. "Better roads attract more traffic" was said. My question is why improvements at one end yet not the other as appears to be the case here.
- I think changes to the Calder greenaway would be welcomed. However, the changes would help ease congestion and reduce pollution
- The proposed plan needs to be in conjunction with the bypass of Flockton and Midgeley. There is no current safety issues around the Colne Bridge area, only traffic hold ups. The Barnsley Road through Flockton is dangerous to traffic as the road is no longer suitable for the volume / amount of trafic. A good start would be to have regular police speed checks through the 20mph zone. This would quickly boost the council coffers in speeding tickets and go towards funding the bye pass!
- Building an industrial park at Mirfield and adding more hgv,s to a congested road hasn't helped having an m62 turn of at brighouse would reduce the traffic more
- There will be too much traffic using oak road to access bradley road.
   Current traffic turning up bradley road off Leeds Road is massive at all periods of the day and adding two lanes on leeds Road to turn up oak road will cause massive congestion.
- doesn't look like it will make much difference at all to traffic. If anything, it will encourage more erratic behaviour.
- Changes will not address volume issues on a644 between m62 and cooper bridge

- This scheme is grossly inappropriate in incompatible with Kirklees and Calderdale declaring a climate emergency. Adding more capacity for cars will encourage driving and increase congestion, pollution, and climate change. We need fewer cars not more. Instead, you should remove road capacity and increase space for walking cycling and public transport. Removing road capacity would avoid expensive projects such as the proposed bridge widening and that money could be reallocated to low carbon transport elsewhere.
- The worst congestion is when approaching the Cooper Bridge junction from the Brighouse/M62 side and joining single lane queuing traffic up to the last few metres preventing right-turners from reaching the junction, due to left turners waiting.

There is also concern about the knock-on efects creating additional heavy traffic through Flockton via the B6118 without a bypass or link road in place.

- You are not taking into consideration the impact on surrounding villages and what the impact of this scheme would make on the residents of these villages. I reside in Flockton village and the traffic problems are well documented, in my opinion this scheme will only make the situation in Flockton worse. kirklees council would appear to have no answer to traffic problems in Flockton any talk of a bypass for Flockton falls on deaf ears or is treated with contempt with the proposed scheme this will increase traffic through Flockton and on the inadequate road system leading to Cooper bridge. More thought should be taken about the scheme and should include spending to include elevation of traffic problems which the scheme would create.
- The cycle path running past the mardens chicken shop mite be a accident waiting to happen. It's a very busy shop in the afternoon and tea time
- This scheme is heavily biased towards cyclists. As local resident, living on the section of Leeds Road between Oak Road and Bradley Junction, these changes will significantly impact on my day to day activities. I will no longer be able to easily get to my property I will not be able to access from Oak Road, the plans also mean that I will also be unable to turn onto Bradley Road at Bradley Junction. As we cannot do a U-Turn, are you expecting residents to drive all the way down to Cooper Bridge to turn around so we can access Bradley Road?? This will add to the congestion at Cooper Bridge. There are already significant shortages for resident parking, which I have reported previously, these changes do not seem to have considered how/where residents will park or how they will get around. I would like to see the plans for changes directly outside these properties and the proposals for traffic movement FOR THESE RESIDENTS.
- The traffic lights also need looking at. Too many accidents because they change at the same time.
- As with all these things it does move the problem to another area but it's good that this is being looked at and it should make an improvement to this location.
- Why are you stopping people turning off the a62 onto Bradley road & other roads at that junction?
- Putting slip roads in every direction will not help. People will simply seer that they are full and divert back to the roundabout. The one going from Leeds Road Wakefield Road is a good idea, but it should be a single lane that will merge with traffic from the roundabout going to 2 lanes all the way to the motorway junction 25. The proposal to stop turning right from from Leeds Road to Bradley Road is a bad idea as this will force more traffic towards the Oak Road junction. Many people use this turning as it leads to a major supermarket at the top of Bradley Road. If the idea

is to ease congestion, it has been proven that widening roads doesn't help as much as encouraging walking, cycling and public transport, none of which seems to have really been changed or improved by these plans.

- As a homeowner on oak road which is really bad for parking as it is looking at the
  proposed parking bays this is only going to make a bad situation much worse not to
  mention the increase in traffic on our road parking needs increasing on oak road not
  decreased with the added planning gone in to develop the 4 derelict houses located
  on oak road this will also increase parking problems
- Don't understand what you're actually proposing here? Let's be honest, you were never going to build a new road. This area has been terrible for 30 years and you've done nothing. All you'll do is build new cycle lanes and expect everyone to travel by bicycle. Meanwhile the potholes get bigger.
- I currently don't believe the existing traffic light sequence is being used to its full potential, especially peak times with the impact and delay the sequence effects the next set of traffic lights you arrive at... increasing flow through cooper Bridge I don't believe the next set of traffic lights will be able to cope and so for the financial investment for just one roundabout is not justified. I would be more inclined to research into the slip road from the M62 at ainley top, I avoid this due to the time spent queueing on the M62, and the danger of high speed traffic passing you while sat, and the cars coming to a stop up ahead trying to force themselves in early avoiding the need to queue scary and highly dangerous risk takers.... Secondly how many people use the junctions Into huddersfield that could potential use an opening west bound at junction 23 of the M62, this would eleviate pressures at brighouse and ainley top. Surley a wiser and more beneficial investment..
- It would be great to know which one way system you have proposed for Oak Road
  as i am a resident on the road and there's not much info in the leaflet that we
  recieved.
- I have started using birkby-bradley Greenway for cycling, I would like to see more such excellent facilities connecting Huddersfield to brighouse/surrounding areas to encourage cycling and walking.
- won't solve the problems. mass missed opportunity. dual carriageway needed all the
  way from M62 to Cooper Bridge given Kirklees's plans for mass development
  around the area.
   my business will be relocating from kirklees as soon as possible due to lack of
  investment, delays and wasted time it costs my business
- I would object to the re-siting of the Dumb Steeple. Its existing location would be in the middle of a large triangular island in the new layout. As the road to the south of that would be one-way, there should be no difficulty in providing safe access for pedestrians to view the listed monument in situ, at no more cost than that of re-siting it.
- My understanding was part of the reason for the new link Road was to provide access to the huge new housing development planned at Bradley golf course and the surrounding land. These changes around Cooper Bridge may alleviate some issues but without further changes further up Bradley Road around the existing traffic lights to the industrial park and Bradley Bar roundabout you will just be creating huge issues to the already overstretched road network in this area. Plans need to be made to detail how the huge amount of additional traffic around Bradley Bar created by these new developments will be accommodated.
- As I said at the original consultation, if experts need to consider more than one option, how can amateurs like me know?

- Don't talk a good job, just get on with it, we are all fed up with the length of time this is taking.
- Agree with the improvements and the requirement to relieve congestion, however, unless this goes hand in hand with improved public transport links and services and other transport initiatives to encourage less car use then capacity will peak in a few years time again requiring further work.
- Please ensure traffic flow is high and has two lanes (inc. crawler lane) to M62
- We would not want any changes to happen to parking on Bradley Road for residents.
- Turning in to oak Road now cause a back log of traffic, you've also not considered the housing and their parking so not sure how you think your getting an extra lane on Leeds Road. Also the chicken place causes road issues on a daily bases. I live in this area so know the issues on a tea time, and the road towards Bradlet Road is not an issue as that moves freely, the issues lie around the old 3 nuns where that road often gets blocked by cars coming down or from the direction of mirfield, coming up from Colne Bridge but I find that your in that queue for about 10 to 15 mins and going towards Colne Bridge.
  Oak Road should be banned for lorries as its a tiny road where they is a park and home parking which makes it more difficult to move on there.
  One idea is the bus lane from around Brooklands could be used as an extra lane at certain times for turning on to that road like they use on motor ways but again your
- In your proposals you propose to remove the right turn to Bradley road from cooper bridge and reroute the traffic through oak Road, this will cause a number of problems. The quality of life for the residents on Oak Road will be worse as this will become the main route to Bradley road for all cars and lorries coming from the a62. Secondly there will be increased pollution around the recreation ground, one of your goals was to reduce pollution. The traffic will be held up by Oak Road, and this potentially will cause a backlog of cars building up back towards cooper bridge, again contradicting one of your main stated goals of smoothing traffic flow. My suggestion would be to allow a right turn for cars coming from cooper bridge on to Bradley road as now. My second problem is the proposal to add a bike lane. Unless you intend to extend the cycle lanes into brighouse with a safe route through or around the motorway roundabout I am not convinced it has much benefits to cyclists and seems a bit of tokenism and basically a waste of council money.
- I currently live on Bradley Road just after the oak road turning, my parent have lived and still do live on oak road and this is the house I was born in, oak road is busy enough as it is especially with a park in there with kids crossing from the local area, oak road is basically enough room for 1 car width due to residents parking outside there houses, it will make the route to Tesco's etc a lot more difficult and longer for people, nor to mention the implications it will have on the residents of oak road only been able to travel one way on a road they live on and will have to take a much longer route to get home and be stuck in traffic just to get home through no fault of there own. Not to mention the additional traffic there will be when the proposed 1500 new homes are built off Bradley road where the golf course currently is.

I really think this is a terrible idea and it should stay as is.

expecting people to park else where.

• The original proposal was better. "Climate crisis" bullshit. Excuse to not fulfill what was an excellent proposal. I see the improvement to stocks bank road/A62 junction has disappeared. Thanks very much. This junction is a bottleneck, it's too narrow to cope. And it seems it will continue so. Brillliant!

- sending traffic turning right up Bradley Road via Oak Road is an absolutely ridiculous idea.
- Need urgent attention on this cooper bridge as on daily my journey it add additional 10-15min which is effective nature and driver.
- Left turn only lane on Leeds Road to Colne Bridge Road
  - •2 lanes into 1 from Leeds Road to continue onto Leeds Road and so people can make a right at Oak Road
  - •Keep the 2 lanes from Leeds Road to Bradley road. Make sure the traffic lights stay on for a bit longer. Where can lorries go if they wanted to continue onto Bradley road? They can't make a left turn onto Oak Road.
  - •2 lanes turning right from Colne Bridge Road onto Leeds Road
- I disagree with the changes to Oak Road. By forcing all traffic from Bradley Road wanting to turn onto Leeds road in the direction of Huddersfield to Bradley junction and the traffic from Cooper Bridge forced onto Oak Road will increase traffic congestion between and at both junctions. Bradley junction is working well for right turn traffic from Cooper Bridge but there is nothing in the plan to improve Colne Bridge Road which suffers major congestion at busy times. I believe Oak Road should be improved to allow 2 way traffic but leave Bradley junction as it is, as it works well. If lorries have to turn right from Leeds Road into Oak Road buildings should be demolished to improve the turning circle or all parked cars be banned. It is too narrow and is a tight turn for longer vehicles; the plan does not show how it will improve traffic flow. Better consideration of green options and removing cars from the roads would be far more future proof. Provide better bus links for Bradley.
- Making oak road the main road would be a disaster. It is a small residential street not made for all the traffic that comes on the road now it is disgraceful
- making oak road needs rethinking as all the new houses on tith house and the farm will have a very heavy traffic on the small road
- Don't put cyclists and pedestrians in shared paths.these never work, and the Highway Code states cyclists can just use the road anyway.
- As well as being a driver, I am also a cyclist. The Cooper Bridge to Brighouse route is the ONLY flatish route between Huddersfield and Calderdale. Currently it is an appallingly dangerous one for cyclists. Kirklees Council/Calderdale Council MUST provide a traffic-free alternative for cyclists perhaps along the banks of the River Calder or the Calder Canal. It is outrageous that cyclists are obliged to subject themselves to such risks. And their inevitably slow progress is of course a further source of delay to the motorists who must remain behind them.
  Also, while you are engaged in your deliberations as to how deal with the Cooper Bridge area congestion, might I urge you in the meantime to adjust the sequencing of the traffic lights at Cooper Bridge roundabout. While the queue along Wakefield Road to get to the roundabout regularly extends up the slip road of the westbound M62, the queues to it in both directions of the A62 are invariably minimal usually no more than several cars long.
- The plan to re-route all right turning traffic along Oak road is a terrible idea. Currently there are two lanes of queueing traffic to turn up Bradley road and, at busy periods, they are regularly both full. To funnel all that traffic along a small road sandwiched between a residential street (with no off street parking for residents) and a children's playground is madness and will transpire to be utterly unworkable. The build up of (single file) queuing traffic to turn right on Oak road will lead all the way back to the junction and will gridlock the flow of traffic through it. And lets not forget that there are plans to build another 2000 houses off Bradley road which will

only serve to increase this already huge traffic load. Please come to your senses now before it's too late! If this goes ahead in it's current form, I guarantee remedial work will need to be undertaken within a year of it's implementation. Don't say we didn't tell you so!

- The proposed change is likely to greatly improve pedestrian and cyclist experience but negatively impact drivers. The addition of extra lights on Leeds road will likely cause greater congestion. The measures to address the heavy congestion regularly at the bridge are decent but not sufficient to greatly offset the issue and be less environmentally impactful than a bypass. The biggest problem is the 1700 new houses being built further east. The majority of those commuting from these new homes will travel through cooper bridge, drastically increasing the stress on infrastructure.
- I can't tell from the plans what the actual improvements are. I cycle between Brighouse, Mirfield and Huddersfield. Some cycling facilities disappear when most needed. Some junctions look great but then later on the cyclist is out back into traffic at a pinch point. Will this actually make cycling between Brighouse, Mirfield and Huddersfield safery than currently?
- I am concerned about the provisions for traffic turning right from Leeds road to go up Bradley Road. In my view the proposal will simply move congestion down the road to the new junction with Oak Road and make matters worse. There is already 2 lane provision for traffic turning right onto Bradley Road and is not currently a problem. The new proposal seems to reduce capacity to turn right from 2 lanes down to one lane how can this be an improvement? I am concerned that large vehicles will struggle to make the tight right turn onto Oak Road. The junction of Oak Road and Bradley Road will become more congested whilst the short 2 lane section of Bradley Road from Leeds Road to Oak road will become virtually redundant. I would be keen to see the modelling to support this proposal as on the face of it the proposals for Bradley junction look like a step backwards.
- The main bottlenecks are between the miller n carter and cooper bridge and again outside mars tons in my opinion both where two lanes fight to merge back into one some just don't want to give way also I don't feel that the blocking off of traffic going up Bradley Road is a good idea sending all the traffic onto oak road which is a small residential road with a recreation area used by children and dog walkers sounds quite dangerous to me somebody suggested that there'd be 110 cars approx an hr I feel that to be grossly underestimated as obvs there's asda, the crem, two schools and lots of residents and other drivers all heading up there currently.
- When heading towards Cooper Bridge via Cooper Bridge Road, many car drivers
  cut through traffic on the inside lane then immediately after the roundabout merge
  onto Leeds road which causes further congestion and risk to drivers / cyclists. Only
  drivers heading towards Mirfield should be in that lane.
- These would definitely be an improvement for people travelling by bike or walking, but this is mostly because what currently exists is so bad. I think the new road layout around Bradley road would be welcome because it currently feels like trying to cross a motorway, it's very unsafe and the air quality is dire. Must be awful to live next to this road. It would make it easier to pass through this area by sustainable modes, which I support. I am concerned about the red section then route towards Brighouse, presumably the Bradley to Brighouse greenway is being relied on to provide that provision but that needs to progress. It is good to see segregation on cycle routes, especially considering the traffic levels and speeds on this road. I hope they are LTN1/20 compliant- wide enough and

provide enough of a buffer to traffic. Also that the timings on signals and way finding

is clear enough for what is a hostile and complicated road environment, particularly around the junction and roundabout.

- The proposed works coming away from Huddersfield seem ok. The works proposed coming into Huddersfield and Bradley road are a big concern. There is to be no right turn from Leeds road up Bradley road instead you have to go further on Leeds road, before you will need to do a sharp right turn into a narrow residential street. This might be ok for cars but certainly not for big HGV's. You are also proposing yet another set of traffic lights at this junction to enable the right hand turn. One has to ask why you can't stick with the right turn as it is now. Before you do all these work you sort out parking and access to Marstens chicken shop as the parking for this business causes no end of traffic worries.
  No doubt even after this public consultation you will do what ever you feel like and
- Not a supporter of banning right turn up Bradley Lane travelling from Cooper Bridge.
   Could see this as sensible if Leeds Road Oak Road Bradley Lane became a one way gyratory
- You are taking the easy option. It is a sticking plaster and not a solution for cars in the long term.
- 1. Please minimise any tree removal and ensure they are replaced.

not listen to the people who use these roads everyday.

- 2. Please take into account the architectural value of the existing bridges in the design of the replacements.
- 3. Has any consideration been given for providing signaling on the Bradley Road/Oak Road junction to provide for traffic turning right towards Colne Bridge?
- The proposed plans will not make traffic any better this will actually make things worse due to the amount of traffic that goes down from 2 lanes to one lane on a stretch with cars parked on either side. Where the issue comes in is the residence parking by the traffic lights by BP your splitting the traffic from one lane to 2 but cars prevent this from happening due to no yellow lines. The proposed plans to make the one way system to gain access to bradley Road will be a mistake simply because I travel during commuting times and that junction is the smoothest on the junction and flows naturally onto bradly Road. HGV drivers will consistently block traffic if the one way route that is proposed goes ahead and will make things worse for the resident and the children who use the park behind the post office. My suggestion would by to stop vehicles parking along the road by Marsden chicken shop as this is the bottleneck for the entire junction.
- ITS ABOUT TIME SUM ACTION WAS TAKEN
- Can people who live on Leeds Road who live between Oak Road and the Leeds Road/Bradley Junction turn left onto Bradley Road so they can get into Huddersfield.
  - How are large vehicles, lorries and buses supposed to turn left into Oak Road, if they cannot turn left onto Bradley Road from the Road/Bradley Junction. This is a very tight junction for vehicles coming into Huddersfield. It is also opposite a very busy shopping area.
  - The plan is putting more pressure on Oak Road which is already a busy road and in a highly populated residential area.
- I live on Oak Road and I think this plan is going to cause a horrible situation for us as residents and our neighbours. The road itself is already busy and this plan does not make us happy.

- Oak Road is a residential road that is already too busy due to the change of the
  traffic light system and in poor repair. Many pets have been injured. It is used by
  children and families to access the park and will cause a hazard to them. Also
  emergency vehicles will struggle to attend the residents. There are also listed
  buildings on this road and the extra vibration from even more heavy traffic will cause
  horrendous damage. This is not an acceptable route at all.
- it appears you are just pushing congestion problems up to Oak road

Cooper Bridge????

- 'Cyclists being prioritised yet again. These changes will have a negative impact on those residents living locally particuarly in the Oak Road/Bradley Rd/Leeds Rd triangle. Proposals will make getting to and from home very difficult. How will a HGV make the turn, from Leeds Rd onto Oak Road?? Even with slight widening, this is a very tight turn Local parking is already extremely difficult. Tree planting in existing parking spaces, and increased traffic flow on Oak Road will make this even worse (cars often park on both sides of Oak Rd, due to lack of spaces)
   No evidence shown, to support the changes. Specifically, how will stopping traffic going up Bradley Road (from Leeds Road and Bradley Junction) improve capacity at
- I think this will cause more traffic troubles, you can have way too many lanes, it will just anger drivers more and cause more confusion than its worth.
- i've noticed when on the few occasions the traffic lights are not in operation the flow of traffic is a better and free flowlng .No artic's stuck trying to go around the roundabout and getting stopped with the traffic lights at red
- Finally a sensible, affordable and realistic proposal that recognises simply taking left turners out of the Cooper Bridge roundabout will make a massive difference to traffic flows.
- The plans look good. I travel down the a62 towards j25 and it takes a long time, sometimes easier to drive to brighouse and go the other way round. Much better for our area to get to the motorway and back
- The option of Oak Road is too dangerous but a better option would be to introduce traffic lights at Lower Quarry Road to access a contra-flow lane on the other side of the road next to the cause-way to Bradley Road with traffic lights at Upper Quarry Road to allow access back to the normal side of Bradley Road. Traffic coming down Bradley Road to then have a direct lane on to Leeds Road there then would be three lanes past Lower Quarry Road towards Leeds. Traffic then from Leeds or from Bradley Road would not be involved in the main lights at Colne Bridge Road. There is room to achieve this.
- I really hope your new option for Cooper Bridge works and if it does, then my rating will be well done!
- Issue is at cooper bridge .. too much change on bradley road where there are no issues!!
- Apart from making Oak Road one-way the other changes are positive. Those of us who live in the area use Oak Road a considerable amount already and to make it one way is ridiculous, to have so much traffic on that road will be of detriment to those who live on Oak Road and what will you be doing to prevent accidents from children in the park crossing the road not to mention the fumes that these children will be exposed to !!! How do you propose that the traffic will be able to turn onto Oak Road without causing even more congestion, the corner is tight enough as it is. I can only see that this will not relieve the congestion but will add to it as well as

causing other issues that will be detrimental to those living on Oak Road, the families that use the park and those of us who live within the vicinity.

- The proposals at the Oak Road junction with Leeds Road result in the loss of 5/6 parking spaces outside properties 1161-1169. Although access has been provided for the driveway at the side of 1169. Residents at 1161-1167 will no longer be able to park anywhere near their properties. In addition 1159 has a driveway that you appear to be blocking off. In short, parking is already a major issue at this point since most families these days have two cars and as a result many vehicles are parking half on the walkway and you appear to be reducing parking to the extreme, which is likely to encourage further parking congestion. Cyclists currently ignore the directions to use the cycle lane at this point, preferring to continue on the footway, and since they will be held up by the traffic lights here due to the proposed significant right turn movements into Oak Road, they are likely to also attempt to circumvent the signal controls, creating a major safety issue. The combination of focused turning movements, parking issues, cyclist delays, not to mention pedestrians, that will all be focused at this point as a result of the improved crossing facilities raises serious concerns in my mind. One last note - your base plan is not up-to-date, as it does not show the large garages at the sides of 1153 and 1169 and the divisions of the rear gardens along the row which preclude vehicles parking to the rear of these properties.
- As a resident of Oak Road I think this proposal is ludicrous. Why divert heavy traffic, Inc heavy goods vehicles, along a narrow street beside a well used park? Air and noise pollution is inevitable and there will be no safe place to cross for children wanting access to the playground area. A beautiful stand of mature trees had better be protected. I dread the whole operation esp considering the huge building project traffic heading past my house to Bradley golf course.
- I've never seen a more ridiculous plan. The idea to stop vehicles turning right up Bradley Road, but instead to divert them around the hair pin junction along the residential Oak Road is beyond a joke. I cannot see how this is possibly going to improve the flow of traffic, but will instead increase impede vehicles and slow them down. Shifting more traffic onto Oak Road will increase the risk to local residents, especially children crossing to use the play area. I strongly oppose this scheme.
- The scheme doesn't consider the knock on effects to surrounding areas. Villages such as Flockton which are far more difficult to get through, not just in rush hour, will be adversely affected, please assess how the scheme will affect that village. Surely there is something you can do to ease the traffic in Flockton too.
- I am fully supportive of changes to A644, the new roundabout at Cooper Bridge and widening of roads. However, the idea to divert all traffic going up Bradley Road down Oak road seems absolutely insane. I drive down Oak road multiple times a day and it is already essentially a one way piece of road with all the cars parked there and the ridiculous amount of pot holes that Kirklees seemingly ignores. What use is the 2 lane stretch from Bradley Junction to Oak Road going to be? That's the clearest part of that whole area!
  - The 2 lanes of road to go up Bradley Road from Bradley junction have never in my 10 years of living in Bradley impacted the amount of traffic trying to go towards Huddersfield and created additional congestion so I can't see what possible benefit this would have to alleviating traffic issues; it just moves it further up Leeds Road. By all means stop traffic turning left from Leeds Road up Bradley Road, this will stop what 1 car an hour?
- Make no right turn from Bradley Road onto Leeds Road (towards Huddersfield) use roundabout by Mamas & Papas followed by left turn onto Leeds Road. Current

situation means that if wagon, school bus or incorrectly positioned car is turning right at front of queue, a whole traffic light cycle is missed and trafficqueing down Bradley Road doubles

- It is so bad this road. From coming of the m62 its shocking. Traffic, the dirt and no cycle lane, then the poor road surface. Its a poor welcome to huddersfield and its in need of a super serious change as the amount of traffic used is massive and really needs 2 lanes i would say and or a split road thats more direct. Drastic changes should be done. And please focus on more of a cycle lane joint with a pedestrian lane. I so hope for a positive change and road resurfacing on leeds road. Huge changes is the answer.
- bringing main road traffic along oak road is totally stupid. there is a children's play
  area on that road. the amount of traffic on oak road now is bad but will get worse.
   whoever thought it was a good idea should have a serious rethink
- This proposal to funnel traffic on oak road will cause increased traffic immediately next to a park which will take away children's freedom to visit the park alongside been a risk for dog walkers in the area. The right turn from Leeds road is tight for commercial vehicles leading to potential accidents and due to volume of traffic will cause tail back and congestion at white cross lights. Alongside this residents on oak road will have noise levels increased and value of their property reduced. Cars and commercial vehicles are highly likely to take short cuts through the Bradley estate where there is a school present increasing risk of accidents to children and residents and increased noise and pollution and a poor impact to the air quality in the area. Leeds Road and Keldregate have been accident areas in the past and this would increase risk in the area. It is my feeling that Kirklees are taking any action possible to push through the housing development in the golf course on green belt land without any care for environmental, pollution or air quality in the Bradley area. Putting money and development before the welfare of children and residents in the surrounding areas. This road work should not be passed in its current plan as this is a highly unsuitable impact on the Bradley area and it's residents. My husband is a lorry driver and feels that manoeuvring an articulated lorry on oak road due to visibility and space will be dangerous for drivers and residents especially in peak traffic.
- from looking at the plans, traffic travelling from the M62 to Huddersfield, will have to
  navigate around the new roundabout. However, from my experience of using this
  junctions, delays are caused by the tight right hand turn around the roundabout,
  which drivers have to slow down for. My view is if this was a junction, or the
  roundabout was realigned, more cars could turn right in the same amount of time,
  as the junction could be navigated faster. furthermore, there is no proposed
  increase in traffic lanes toward huddersfield.

Additionally, the removal of vehicles travelling up Bradley road at Bradley junction, would create a significant increase in vehicles using oak road which is only a narrow residential street, especially with the increase of HGVs using the road. this has the potential to increase the noise and AQ impacts at receptors on Oak Road

Diverting traffic from going up Bradley Road from Leeds Road is absolutely crazy. I
use that junction on a daily basis and there are almost always 8-10 cars queuing at
the lights to go up Bradly Road.

How will diverting them along Leeds Road and Oak Road not cause further congestion? Turning right from Leeds Road to Oak Road and then turning left from

Oak Road to Bradley Road will be at gridlock.

Things will only get worse with the houses being built at the rear of Villa Farm and on the golf course.

The best way to tackle the traffic levels would be to provide an alternate route that takes traffic off Leeds Road and Bradley Road. If you're adamant about digging up the golf course, then why not build a relief road that runs parallel to the M62 from Bradley Bar down to junction 25?

• As with the previous proposal, the scheme fails to address the potential congestion at the right turn into Oak Road that will result from the increase in heavy commercial and private vehicles on Bradley Road, predicted by the Kirklees Development Plan increasing housing and commercial development off Bradley Road. The current layout at the Bradley Junction / Leeds Road provides for two lanes of traffic onto Bradley Road, this improvement scheme proposing a single right turn onto Oak Road is only one lane and not suitable for the heavy commercial traffic that needs access to the industrial estate on Bradley Road.

The confluence of roads, rail, river and canal at Cooper Bridge can only be properly resolved by a significant, radical and expensive development. The proposed improvement scheme might increase the flow of traffic in some directions but will only move the pinch points and extend the length of congestion on the approach roads.

Please fix the flooding under Cooper Bridge, two lanes each way, sort out the roundabout but please leave the Bradley Junction alone, it's the best and possibly most cost effective solution to a complex junction – plant more trees if you can but developing Oak Road is not an improvement.

- Just glad you have dropped the link road idea, at least leave that beutiful area alone undeveloped and hope that silly idea of building on golf course at Bradley will be dropped soon too
- The proposed provision of two lanes travelling towards Huddersfield on Leeds Road at Bradley is sensible, as this is currently often a location for congestion as the road goes from two lanes into one at the Bradley junction.
  However, I cannot understand logic of preventing traffic turning right off Leeds Road onto Bradley Road and making it turn left at Oak Road only all this will do is MOVE the congestion further up than it currently is, rendering the positives from the two lanes I've just mentioned obsolete, and causing more congestion closer to the houses and businesses close to the Oak Road junction. There are currently no problems with traffic turning up Bradley Road from Leeds Road (I use this junction every weekday), so I am unsure at the logic behind this decision if the proposals were altered, to RETAIN the ability to turn up Bradley Road from Oak Road (i.e. from Dewsbury to Fixby), AND to introduce two lanes towards Huddersfield on Leeds Road, that is what will improve congestion.

Also, the proposal of creating two lanes on Wakefield Road towards Dewsbury near the scrapyard is a very sensible idea, as traffic currently always backs up a long way from Cooper Bridge, which should be (at least partially) alleviated by creating two lanes.

 The motorway to Cooper bridge was round about is the issue. Getting into Mirfield is awful!

- This area need some improvement As an entry to Mirfield it is dreadful, dirty, sewerage works and definitely puts people off
- Hoping the scheme is started soon
- The proposed housing developments in the Bradley area will substantially increase traffic and by the time the work has been completed, any so called benefit will have been negated and you will need to rethink the whole situation again. It is not just the immediate area but all the new builds up Leeds Road, Raistrick, Outlane are already causing congestion. Bradley Road is congested most of the time and can be dangerous at school day times and peak times (just about all day every day) Too many housing projects will only make matters worse and we will have our community walking round with pollution monitors. Not to mention the building on green sites. We cannot win whichever way you go but the money could be used in other more needy ways. We cannot keep our population growing while you spend money trying to keep up with demand not going to happen!
- Concerned with regards to traffic no longer being able to turn right onto Bradley Road from Cooper Bridge, as it is commonly used, and I imagine there will be heavy traffic jams waiting to turn right onto oak road with the amended changes.
- You have spent a lot of tax payers money to draw up plans and disrupt residents lives about the uncertainty of what was going to happen. You still do not listen to residents views. The major problem is too many vehicles on the road. Need to look at trains for goods transportation. Do not need more housing, because this will cause more chaos on the roads. Bottom line too many people in country. Can not say that I approve of filling in a survey on my views. You probably will not take any notice of what residents say any way.!
- The proposals favour motorists disproportionately. The cycling facilities planned aren't good enough.
- Don't put cyclists and walkers together. Create segregated cycle lanes through armadillos. Reduce speed of road to 30mph through a TRO. Cyclists need to be able to get to mirfield in the right hand lane at the roundabout. Can't see how you're going to solve that. Plus more toucan crossings are needed on leeds road to get to the greenway. This is hardly mentioned. Very poor cycling and walking ideas here, comes across as lip service.
- First thing that springs to mind is the Miller carter steakhouse. Looking at the plans if I'm cycling from Huddersfield to Mirfield I have to turn right here where the steakhouse is. This means using your segregated cycle lane, repeatedly stopping or dismounting which slows my journey tremendously and then how am I supposed to get across this carriageway to ravens Thorpe direction. Granted there many be a crossing (not toucan though) but this is completely undermined by the Highway Code stating cyclists can use the road anyway. All of this is a massive waste of the taxpayers hard earned cash. These proposals don't discourage car use at all. Where are the bus lanes? Why should cyclists share such a tight space and cycle towards each other? Why in this day and age are we still putting motorist before other road users? This really is a poor attempt.
- The proposed plans look good and will aid congestion. It may cause disruption for a period of a few years whilst it is being completed so a well organised road work plan will be required
- Not enough space or priority given for cyclists in these plans. If your going to
  encourage use of bicycles then this should have far greater priority in these plans.
  Two way segregated cycle lanes are dangerous and j wouldn't use them. Why not
  use armadillos? Advanced stoplines?? Plus the speed limit of 40 is way too quick for

this road?? Why no bus lanes planned. This route would be brilliant for express bus services.

- Aside from congestion, these plans will contribute extremely little to increasing air quality of the area. These plans are clearly designed to make motorists journeys quicker and do little to protect more vulnerable road users or to get more people walking. You've turned what was a fairly simple road into a complex maze. This past year I have taken up cycling and would gladly do so more were this road quieter. Looking at these plans and designs you've got there's nothing here in all this esoteric infrastructure that would encourage me to cycle. I do support the creation of a cycle route from Bradley to brighouse but that's not relevant here. These plans and the funding here give us a real opportunity to discourage car use and to spend a lot of money making sustainable forms of transport more attractive, it's shameful you haven't done that. Why not dedicate a whole lane to cycling. Yes that's right, a whole lane. And force cars down to one lane. This road needs calming devices, not fancy designs. We need to slow cars down, that helps air quality, and make it blatantly obvious that we are encouraging cycling and walking. Not giving the most eco friendly and yet most vulnerable among us a tiny bit of space where they have to cycle towards each other
- I just don't understand why you're spending so much money potentially on benefiting cars and HGVs that are choking the atmosphere of this area. You won't reduce pollution or congestion, because you aren't making cycling or walking safer, just more inconvenient. I am concerned about the cycling route down Bradley road and again on leeds road. If I were doing this I would completely rethink how I can make this area more encouraging for sustainable transport and discourage motorists. Even though this is a major transport route there's no reason you can't create bus or taxi lanes.
- What are the plans for the existing "allocated" parking for the row of (9) houses on Leeds Road immediathefore Oak Road? This appears to have disappeared from the draft plan.
- I don't few safe cycling on here as it is and I don't think your improvements would make me feel safer. Kinda feels cyclists are an after thought to your plans. The road works well for cars as it is.
- I have noticed that you have changed the sequence of the traffic lights at the junction further up to coincide with the consultation, which has eased the traffic at Cooper Bridge roundabout heading out of Huddersfield. What this has resulted in is that Colne Bridge is completely snarled up, especially when there are lorries from the quarry on the two narrow bridges. A 35 minute return journey has just taken an hour because of this, which impacts on my ability to work and contribute to the economy. Traffic is queing along Dalton Bank almost back to the point where the road goes from 50 to 40. There will be an accident there at some point, as one does not expect to find a line of queuing traffic on such a road when emerging from a bend. That accident will be caused by your decision to shorten the decision to change the traffic light sequence and give cars turning right onto Leeds road less time. Well done!!!!
- Plans don't look to make walking or cycling easier or safer
- I tried cycling from Mirfield where I live to Huddersfield where I work. The cycling on the greenway was easy but the roads felt very unsafe. I also cycled on the canal path, which I think could be a better way for cyclists into Huddersfield, but would need a bit of surface and lane improvement to make it safe for everyone. I think this off road route could be an encouragement to walkers and cyclists.

- The proposed alterations look viable maybe a seperate lane is needed for bus services to Dews Hudds and a poss direct link rd for trucks.
- Don't see many cyclists on this route on a regular basis. Feel the provision of the proposed cycling facilities are a waste of resources considering the amount of usage.
- How will the proposed scheme of adding a further lane (that will STILL get backed up then remain stationary as they turn right from Tesco's) improve air quality for the residents of Leeds Road?

How will the air quality improve for residents with stationary traffic heading to and from Huddersfield?

How will congestion be relieved when it is clearly evident there will be a bottle neck on the Huddersfield approach to turn right into Oak Road. Traffic now going into town is free flowing. (Believe me, I live here....I've not relied on a dip test of surveys) By putting traffics lights and a filter, how on EARTH will this improve congestion and queuing??? This is literally the worst idea in the history of ideas!

The plans propose removal of some mature trees along Leeds Road - what will replace them? How is this an improvement on air quality?

How will residents living along Leeds Road return to the carriageway into Huddersfield? Will there now be a huge diversion to Cooper bridge roundabout and back in? How does this relieve congestion and reduce travelling time?

The current reckless double parking of customers for Marstons is a danger to pedestrians, cyclists and most road users. This scheme will exacerbate the current situation. I have raised this with our local councillors prior to this consultation. How will this be rectified? Their current parking situation clearly isn't fit for purpose as it is....

How will this scheme support housing growth for the residents of Leeds road? What benefits will they see? Will there be any adverse affect on values of our properties?

I suffer from asthma. How will this scheme support air quality for me living on Leeds Road? What do the current read outs say (on the air quality box outside the post office) and what does your model forecast these will be? Will there be any recourse should these projections prove inaccurate?

• As one of the objectives of the scheme is to improve the environment in the area and therefore improve the air quality how does widening roads which allow vehicles to travel even faster achieve this?

Instead of wasting millions on a scheme that merely moves congestion from one area to another try introducing and enforcing speed control measures in the form of speed cameras and a congestion charge.

Either or both measures would go a long way to improving the air quality in the area and also pay something towards to the upkeep of roads.

 This COULD work to alleviate traffic, however does not mean more houses can now be built! I reside stocks Bank Road and traffic is horrendous. I'd like to know what will be done to stop cars cutting up coppin Hall when Huddersfield Road is busy.

Also walkers- I cross Leeds Road to get to the footpaths behind the 3 nuns. Its awful to cross

- Why is there no consideration of bus uses in these plans and this survey?
- The proposal to prevent traffic coming from Cooper Bridge turning right into Bradley Road is ludicrous. Oak Road is far too narrow to accommodate the current volume of traffic which turns up Bradley Road, even if the proposal to make Oak Road one way is carried out. Additionally, large vehicles attempting to turn right from Leeds Road into Oak Road will have severe difficulty negotiating the tight corner. How many vehicles per hour currently turn right into Bradley Road from Cooper Bridge at off peak and peak times? Has a comprehensive traffic survey for each hour of the day of this manoeuvre as it takes place now been carried out? I fear that the whole scheme will sink under the weight of traffic attempting to turn right into Oak Road and will result in lengthy queues back along Leeds Road towards Cooper Bridge past the present junction.

Business parks have been developed along Bradley Road with the consequent increase in traffic from Cooper Bridge - few people working on this site live locally. The housing development just proposed at Villa Farm, and the hundreds of houses planned at Bradley golf course will add considerably to the traffic travelling up and down Bradley Road throughout the day. I have lived in this area since 1986 and remember the congestion on the A62 before the current road layout was adopted to allow two lanes of traffic to turn right from the Cooper Bridge direction up Bradley Road - the queues were horrendous. Given the increase in housing, the business park traffic, and general traffic levels I urge you to reconsider this part of the scheme before a serious and very expensive mistake is made which will reflect badly on planners and designers and cost a fortune to rectify.

- I believe you are moving the congestion further up the Leeds road to the junction with Oak Road. I do not believe this solution is well thought through. It does nothing to elevate the number of cars along the section of the Leeds Road nor will it have a significant downwards impact upon air pollution in the area.
   When there are issues on the M62 and the Bradley Road is used to bypass the issues the congestion will become even worse.
- Is there anything been planned to aid the congestion down Leeds Road from Roberttown? This has a knock on effect on traffic right back to Heckmondwike at certain times and is my personal main area of concern.
- The plans regarding the roundabout at Cooper Bridge are good and the new slip roads taking traffic from the roundabout have been needed for many years. Glad to see finally happening.
  - However, the plan to prevent traffic heading toward Huddersfield from Cooper Bridge then turning right up Bradley Road is less good and will worsen the situation for traffic normally turning up Bradley Road. I can fully understand the need to give extra time for other routes at the Bradley traffic lights, but expecting traffic to then turn right along Oak Road will create a bottleneck there. I have regularly queued at the present right turn for Bradley Road and can assure you that "the expected increase of c.110 vehicles in the peak hour which equates to less than two vehicles per minute" is a huge underestimate. In peak times pre-Covid it was not always possible to enter either of the 2 lanes for this right turn so all these vehicles will now be queuing to turn right onto Oak Road. This will require traffic lights with a reasonable green operation time thereby creating a further delay for traffic coming from Huddersfield.

I know this will be expensive, and possibly be regarded as an eyesore, but has a

flyover from Cooper Bridge/Leeds Road been considered? This would then remove any need for a right turn onto Oak Road and traffic flows would be unimpeded.

- Having traffic unable to turn right coming from cooper bridge is ridiculous and will cause havoc when they turn onto oak road. It will be noisy for the residents living on oak road and cause build ups of traffic when vehicles cannot turn right onto oak road due to opposing traffic. Also stopping left turns from Leeds road to Bradley road will make it difficult for people who do not know to turn up oak road and miss it as there will be nowhere for them to turn around for a while, causing more issues further down the road. Additionally, Oak road is not wide enough for the vehicles such as large lorries etc that use Leeds road and Bradley road.
- Looking at the plan I believe your going to cause more problems around the Bradley junction
- as a resident of Leeds Road [redacted] your so called improvements do not take into account our safety.
  - 1. You plan to move the cycle lane over the road where currently it acts as a buffer zone between residents parking and the outbound traffic. Removing this would increase the accident rate.

2a. for residents on Leeds Road between Oak road and Bradley Road you are to terminate the left turn at the lights. This puts an extra mile on our journey to the closest supermarket. oh no wait we then can't turn right on the approach to the white cross pub? so are we to all including everyone else wanting to turn right up Bradley road have to devalue the houses on oak road and make this road even more dangerous than it already is?

2b. when returning home from picking up my children I would then either park outside my house (now with no cycle lane that offers minimal protection anyway) against the flow of traffic then having to pull out into now 3 lanes of traffic on an already busy road because you want to make oak road one way? and therefore increasing my distance to my home as I'll have to drive on toward Brooklands to turn my car around to so that I can park it correctly and not against the flow of traffic.

### 3 Martons Chicken shop.

This place at the best of times is a nightmare for the residents of Leeds Road with them (Marstons) not allowing their own staff to park in their carpark so they inevitably park outside everyone else's home for 8 hours at a time making it highly inconvenient for us all, creating a knock on effect for people haveing to walk considerably further to their home sometimes with heavy shopping. If you are going to make any improvements to the traffic in this area then may I suggest relocating Marstons to somewhere else.

With your new plans, customers of Marstons will inevitably park in the cycle lanes and again outside residents homes making it even more impossible for us down here on Leeds Road.

- The scheme looks good, hope it helps
- Why is there no mention of HGV in the area? There are very high movements of HGV vehicles each day. The proposal to make Oak Road one way from Leeds Road to Bradley Road is impractical and could be dangerous. Impractical because of long vehicles turning into Oak Road and Oak Road into Bradley Road and also because there is no facility for pedestrians crossing Oak Road. Reducing the size of

the playing field/recreation ground is unnecessary and polution will increas in the area because of the volume of slow moving traffic and large diesel engine HGV vehicles exhaust emissions.

- It will be enormous cost with very little gain
- Roads too fast
- A dedicated left turn into Wakefield Road. Also dedicated left filter into A62 from much further east along Wakefield road to avoid the roundabout. Would allow better filtering of traffic.
- As a resident on Oak Road I totally object to the proposed improvement scheme, it
  will bring much more traffic including buses and wagons on Oak road, worried for
  children using play area, worried about noise, air quality, we already have double
  glazing which will not be sufficient in keeping the noise out of our home, I would
  expect the council to install at least triple glazing for all residents in oak road with no
  cost to us to eliminate the noise.
- I don't think this would make the improvements better, this should stay how it is
- Oak road is already busy and dangerous. You often can't see cars coming up from Leeds road and they travel fast
   This puts more dangers on the children in the park. More accidents will happen

If Oak road isn't used, other roads will be used as a rat run and put more pressure on roads already used at speed despite children living in those areas

I get the need for change but using Oak road is not the answer

- Amazed that on a busy day my travel from the m62 slip road to cooper bridge roundabout can take 12 minutes.
- It makes the congestion a lot worst on Leeds road if we cannot go straight up Bradley road and the road leading to Bradley road in the new proposed scheme is very narrow and not good for traffic
- Oak Road would be far too busy, the road is already very congested as it is.
- I live on Oak Road and it's a very busy road. I have young children and the park is opposite our house. I do not want traffic from Leeds road cutting across Oak RoD. This us a terrible dangerous idea affecting green space and local residents both old and young.

Oak road should be a safe quite residential road not a highway.

This will also devalue my property. Cause air and noise pollution.

Please rebook at alternatives plans.

- Please ensure lines are painted and kept up to regularly for the people who often fail to be able to go round a roundabout in the correct manner. © Can you add a huge sign in capital letters saying "You have an indicator so use it!!!"
- So far as I can see there is still a pinch point by the recycled car parts place and along past the Old Corn Mill with multiple lanes coming down to one lane each way so it will just move the bottleneck along and the resulting block back will lead to the same congestion. From a cyclists point of view until the Greenaway is created the road from Cooper Bridge to the Brighouse roundabout will continue to be a death trap
- I am registered blind. Do not want more traffic in front of my house which is on oak road. Dangerous for children getting to recreation ground from oak road.

- Plans to restrict access to Bradley road at the white cross junction are ludicrous.
   Oak road isn't an ideal road to deal with all the traffic. I drive an emergency vehicle and to go on oak road in blue lights at peak time would slow us down no end.
- waist of money!
- The wider the road the more cars it will attract.
- This will force cyclists to use the cycle only lane. In addition, the 'straight on' at Cooper Bridge when coming from J25 on Wakefield Road appears to then feed into a 'Give Way' junction. Will this work?
- I'm still waiting for a rely to the issues I raised in 2018
- So many junctions can be improved by allowing left turning traffic to continue. Good to see that here.

Would be good to consider allowing electric cars in bus lanes.

- The junction is a secondary issue to the feeder road to the Brighouse M62 junction. It would be better to focus on improving the road and access from Cooper Bridge to the M62 and then review the Cooper Bridge to Bradley Barr section
- The area is very busy with traffic making walking and cycling pretty unappealing, noise pollution, roaring traffic resulting in safety issues, traffic fumes, its just not good, even waiting at the bus stop is particularly unpleasant. Any improvement is welcomed on these matters, although road widening only encourages more roaring traffic, more noise pollution, more air pollution. Maybe actively encourage more people back on to railways and buses and away from cars now covid has dropped. There has been no visible messages of encouragement of people back to public transport from government, nor public transport in general.
- How much journey time will this £75mill project save?
- As with all road improvements a reduction in waiting times leads to an increase in traffic volume. While the current proposal has multiple lanes close to the junction which will give a perceived increase in speed through the junction in the context of the wider area where it reverts to the single or dual carriageways there will be a slight increase in traffic density leading to slightly longer delays for those joining these roads further out. Net result not much change, only real option reduce the need for individual journeys, not more road changes
- Be out of date by time it's done
- As part of any improvement please can you include as review of the A637 at flockton to assess the impact of m62 m1 through traffic
- I don't travel through Cooper Bridge very often but when i do it always seems to be congested, so any improvements would be good
- This just smacks of tinkering at the edges, putting down a bit of fresh paint and changing a few priorities instead of grasping the nettle and putting in a solution that would be good for the next 20 30 years.
   I can't believe that the original "preferred option" from only 18 -24 months ago has been ditched due to few eco warriors and the need to save a few old trees.
   Congestion will not be significantly improved and the queues will only get moved

from the current Bradley junction up the road to the junction with Oak road. Traffic coming from the motorway will still have to queue and use the roundabout the same as current so no improvements there.

When cycling from Huddersfield to Heckmondwyke we will now have to travel towards Brighouse before crossing 7 lanes of traffic to finally head back in the right direction - this will not get used by most cyclists - myself included - and will just cause more hostilities between car/van users and cyclists.

Go back to the "preferred option" from 2/3 years ago, build the bypass and sort this out once and for all.

- I would strongly object to any changes that could result in increased traffic along the B6118 as this road is not suitable for the current volume of traffic & the size of vehicles that currently travel this route. It is totally unsuitable for pedestrians on certain sections i.e. the pavements are too narrow to safely walk when large vehicles are passing and cylists are in constant danger.
- Use a 'blue circle' lane at roundabouts to avoid the ridiculous situation where cyclists proceeding around a roundabout have to give way to traffic joining it impeding progress. Crossings can be useful for pedestrians and less confident cyclists.

When a cycle lane or shared-use pavement rejoins the main carriageway have a protected on-ramp. Never have a right angle turn to a give way. Use these guidelines for all your road improvements for a better experience.

Use 'filter ahead' for cyclists at traffic lights wherever possible - eg opposite the 'Three Nuns/Miller Carter steak house'.

- Building a much larger traffic light controlled roundabout extending into the field behind the current roundabout at cooper bridge, and allowing the 3 roads, 1 from the motorway, 1 from Liversedge and 1 from Mirfield to join onto it further round, plus making the road from the motorway 2 lanes for longer, say back to tree line by the old car breakers yard would allow better segregation for destination would vastly improve the journey times at peak times.
- would re-bridging the Brighouse line to 8 lane help to aleviate congestion on match days? plus allowing capacity for dual-carriagewaying? in readiness for the Huddersfield Line to be electrified! relocate car dealership white cottage? reroute gas services to facilitate left turning to J25 M62?
- Removing the right turn onto Bradley Road especially for bigger vehicles seems
  ludicrous. Lights at the junction of Oak Road will only move the problem and dump it
  outside the shops (Tesco). Oak Road will be dangerous and with a
  playground/residents it will take a serious incident until it's realised.
- I think that the proposals should not go ahead as there is just too many cars on the
  roads around here and allowing more on the roads will just cause a hold up of traffic
  along other roads in the area there are loads of traffic lights around the area to
  slow cars down. It's such a lot of money to be spent it would be better to feed the
  starving in the UK.
- As a resident of oak road my concerns are reduced air quality, safety of the children as play area opposite, excessive noise, due to extra traffic using oak road, the noise as it is, is very loud but with more traffic would be excessive, interfering with our quality of living, reducing the value of my property, would expect council to install triple glazing for all residents on Oak road.
- Looking at the arrangement of the lanes, they appear to be designed based on model outputs rather than observed lane usage. I would suggest fewer merges and more effective lane use, the radii are quite tight reducing actual capacity, then where the merge occurs there will be a delay not represented in the model but is very likely to occur on the ground.
- Before wasting tax payers money on an unnecessary project what will not be worth
  it, spend the cash on getting the roads put in order like Leeds Road and Bradford
  Road and dozens of other roads in the Huddersfield area, that would be money
  worth spending.

- Just get it done, it's desperate
- If traffic from Colne Bridge Road to Bradley Road went via Oak Road instead then Bradley Road could be made one-way from Oak Road enabling left-turning traffic to proceed out of there without the need to be traffic light controlled.
- Prefer the discounted option instead of the roundabout.
- At 63 I'm a lifelong hgv driver. I wished I'd become a civil engineer. A simple and cheap way to relieve congestion is to extend the two lanes approaching the junction from the M62. This would maximise trafficflow on the grenn light as the present lanes are never full. The green light time could be reduced by 2 seconds and added to the time for traffic on the A62 heading west to help reduce congestion there. The A62 east is just fine, never see holdups there. Cmon guys its not rocket science!
- Looking at the proposed plan I don't think it will ease congestion much.

•

- 1. Preferred option shows 2 lanes in both directions from Cooper Bridge to A644 + cycle lanes either side (& impossible to see re. pavements). However no mention is made of widening the road. It is currently single lane initially after A644 junction towards CB & not wide just to put a line down the middle & call it 2 lanes. This already causes major traffic congestion back up A62 and A644. If this scheme goes ahead it is essential it includes 2 (full-width) lanes all the way from CB to A644 and that traffic light phasing at CB does not penalise local traffic from Leeds & Dewsbury to J25 in favour of Hudds to J25 traffic. Scheme also needs to prevent traffic from A62 Leeds blocking the junction from A644 Dewsbury such that when traffic lights are in A644 favour no-one can move. I am very concerned that in improving traffic flow between Hudds and J25 this scheme will make things worse for traffic from Leeds & Dewsbury, especially those travelling to J25.
  - 2. The volume of traffic from A62 to Bradley Road already backs up and needs all the flow that 2 lanes into 2 lanes at a shallow angle can provide. This scheme will require all of that traffic to turn right from a single lane at a 135 degree angle into the new one-way Oak Road. Have you really modelled the volume of traffic (in non-COVID times) and the impact this will have especially at school times (All Saints, further up Bradley Road) and taking into account industrial estate and proposed extensive new housing? This scheme will create a massive problem for traffic in that direction (From CB, currently turning right at Bradley junction on Bradley Road.

    3. There are regularly quarry lorries parked up on Bradley Road before 8am waiting
  - to turn right onto Lower Quarry Road. Presumably they aren't allowed on site until 8am. This currently causes tail-backs to Cooper Bridge and beyond on the A62 towards Leeds and A644 towards Dewsbury. On the proposed scheme the A62 would still be 2 lanes at the position where they loiter & therefore if they are allowed to continue to do this the A62 on approach to Bradley Junction is effectively turned into single lane and will undo any advantages you can achieve through the wider scheme.
- I have recently moved to huddersfield and started commuting through this area I immediately identified this as one of the worst roads I have driven on, so the changes are really welcome. Even more importantly, I always see poor cyclists and pedestrians in a fair amount of danger and looking very uncomfortable trying to use this area. I am an experienced cyclist and felt very unsafe when riding through this junction (hudds to dewsbury) to work. The changes look like exactly the sort of thing we need to make it safe particularly in allowing crossing and getting over to the right hand turn to mirfield- and encourage less confident cyclists and pedestrians to make their journeys in a more sustainable way. I hope you can complete them as described without any corner cutting!

 As a resident of Leeds Road where the new road is going to be this will affect me majorly

We already have to put it with large amounts of traffic and pollution and cannot open our windows at the front of the house this is likely to increase.

We put up with constant traffic till late at night and from very early in the morning and have disrupted sleep already

I parked outside my house [redacted].

With the new changes to the road layout I'm unlikely to be able to do this due to the street planting

Parking is already at a premium and sometimes we have to park streets away and walk back to our houses

I work shifts and sometimes this means late at night I'm walking home alone as I have no option

Also if I wish to travel into Huddersfield town centre direction I will now need to drive all the way down to Cooper bridge to turn around and travel back up meaning I'm adding extra time on my journey

I know this will be of no interest to you and does not affect you but one thing on top of another will affect our lives greatly

If anything the traffic needs reducing on Leeds Road on that section not increasing There have been no reassurances for residents around parking or noise or pollution I do not agree with the changes and the major disruption to our lives permanently.

- Please let's just get this done ASAP. It's been far too long overdue.
- The improvements should be linked to improving the current situation, and not be used to facilitate the building of even more houses at Bradley. If these houses are built, even with the proposed improvements, congestion for people who live nearby and use these routes will be even worse and totally unacceptable.
- There do not need to be any changes to the cooper bridge roads. Given the climate emergency we should not be enabling more cars etc I say that as someone who has to use a car to get to work because there is not good enough public transport. Please do not make these changes, stop building roads at all. Thankyou.
- I do not like the proposed use of Oak Road. My husband finds driving back and forth (Birkby to Batley) via Bradley Road and Cooper Bridge for work is usually fine at the moment. Due to the declared Climate Emergency I cannot see that increasing the traffic flow will be beneficial. Before the pandemic increasing flow generally meant that a route just became more popular and so the traffic increased to match the capacity. Since the pandemic and the proposed introduction of more electric vehicles I am not convinced that individual car transport will increase as much as predicted. So either the road changes will not reduce the total amount of traffic or else if traffic reduces anyway due to other societal and financial changes the expense, disruption and loss of wildlife habitat might no longer seem necessary.
- Neither the preferred scheme nor the discounted scheme tackle the problem with the access towards Huddersfield from Leeds. A bottle neck will still occur at the Three Nuns/Shell garage junction. I also don't believe that either scheme will alleviate queuing traffic from the M62 either.

I personally travel via Brighouse from Cleckheaton to avoid this junction in the morning. It is a lot quicker as it tends to be a car park around 850-910am when I would potentially access this junction. The proposed changes do not appear to be about to improve my journey to work. Instead they look to make my journey longer as people avoid the junction especially during the unspecified works period – of which there is no indication – and the inevitable delays to the project.

From this junction, I would then need to turn right up Bradley Road, except this proposal says that this will be barred and I will have to queue in single file traffic to turn up the single lane that is Oak Road. I can imagine that drivers in the direction of Huddersfield will be over and undertaking each other on the proposed two lanes whilst jostling for an improved position in the traffic. I'm at a loss how it was considered a good idea to have articulated lorries turning right up this tight right hand bend past residential houses. If a HGV doesn't make it on the first attempt there will be further delays to all lanes in both directions whilst the driver negotiates the turn. The planners seem to have disregarded the health and property values of those who live on Oak Road. These properties will potentially become unsellable with the dramatically increased vehicle access past them.

The scheme may improve my journey home slightly as I do travel via Cooper Bridge to get home. The addition of a filter lane for M62 will make the journey towards Leeds less congested but again the junction between Cooper Bridge and the Three Nuns/Shell garage will still be a jostle for position especially if following a HGV or tractor.

Overall, I feel that this scheme falls short of its intention. I cannot see who will benefit apart from those supplying the materials to complete the project.

- dont come out with rubbish eg Oak road you ask for feed back where is the box
- The Oak road change is not going to work. The number of cars which will have to go round the other roads, becuase of the one way system will increse traffic flow.
   Too near a play area. Too near housing.
   I will reply further when I have fully understood the other plans.
- Sorry but these plans don't go far enough to support cyclists safety.
- Making oak rd.one way to take traffic for Bradley Rd.is not a good idea. Putting traffic lights to enable a right turn from Leeds Road to Oak Rd.is just moving the problem from Bradley junction further along Leeds Rd.If this happens I anticipate long queues from the new lights. The right turn onto Oak Rd. from the Leeds direction is also very difficult and neither the turn or Oak Rd. are suitable for large vehicles. It will also increase journey times (and pollution) for traffic heading towards Bradley Rd. from Leeds. Blocking the bottom of Bradley Rd. will adversely affect ColneBridge Rd where the main problem is motorway traffic. Sending more traffic on Oak Rd. will create more pollution right next to a children's play area and if the road has to be widened would this mean the loss of mature trees and green space-not helpful for a climate emergency.
- Shouldn't we concentrate on repairing what we have rather than spending money on alterations? The pollutants will go down as we change to electric cars etc. I can't see that the proposed changes will make any difference. If you want to speed up traffic, the only way I can see it happening is with flyovers.
- Congestion at Cooper Bridge is consistent; especially prior to lockdown. Work should be carried out, where possible, outside of busy periods (i.e. rush hour). It already takes me an hour to get from Leeds to Huddersfield, roadworks should not increase this further.
- it is ridiculous that you are proposing to send all traffic onto Oak Road instead of using the existing route via the bottom of Bradley Road
   It doesnt make any sense at all and will cause horrendous pollution for the residents of this small street as well as safety concerns for children access the play ground

- Please don't get rid of the turn for Bradley Road it's not broken so it doesn't need fixing change the traffic light flow time the lights better
- to try and use a minor road, oak road into a shortcut is ridiculous this is a narrow road which goes by the play area. Will not safe a lot of time on journey times.
- Oak Road is not a main road and trying to expect all traffic to use this route will only create even worse issues. Have you ever tried to turn right at the end of Oak Road onto Bradley Road at 5pm? Oak Road is directly across from Tesco and is already quite dangerous trying to exit from Tesco and now exiting traffic will need to be able to see traffic turning right into Oak Road and traffic continuing on Leeds Road. How will HGV traffic negotiate the right turning into Oak Road? There's also a children's play area to consider, now being next to a re-classified 'main road' how is this deemed to be safe for children? The residents of this road have had to endure the rat run for years and now the extra traffic, this really is not fair on these residents and homeowners. I can guarantee their thoughts and concerns are not being considered and this ridiculous scheme has already been signed off and agreed. The extra traffic will end up going through Bradley/Deighton as the tailbacks to get onto Oak Road will be horrendous so people will use an alternative route, which hasn't been imacted and will cause other issues for the residents of the area.....all this for extra seconds on a journey.....this is all irrelevant when there's an accident and it will then be utter gridlock. But I feel everyone who completes the survey and objects to scheme or raises concerns will be useless as the work will go ahead, so no point having a consultation or feedback survey, the deal is done. Sorry that's how I feel, you may as well remove the play area also as it will be empty and certainly not healthy for kids to be breathing fumes and playing dodge the commuter trying to get there. I see nothing positive about this scheme.
- This work does not justify the cost and only shows limited improvement for people and bikes. No improvement at all for cars.
- You are planning to move a right turn which, at present, is at a reasonable angle, causing little real disruption along Leeds Road towards Huddersfield, forcing all traffic, no matter what size, to complete a turn at an acute angle into Oak Road. Introducing this turn will entail stopping traffic leaving town travelling towards Cooper Bridge to allow these manoeuvres to be completed. Oak Road is barely suitable for traffic from Huddersfield currently wanting to turn right towards Colne Road at the Bradley Road / Leeds Road junction.
   There is also a childrens playground on this road.

So you are still going to interrupt traffic flow, for no benefit which will be discernable to a motorist, just a bit further up the road than at present.

You are, apparently, going to increase / smooth (?) traffic flow towards Huddersfield, making it more awkward for traffic wanting to join Leeds Road as there will be fewer breaks in the traffic on Leeds Road.

You are going to increase the risk to children accessing the playground, exposing them to heavier traffic.

All this so that "Kirklees" doesn't "lose money" which, when it comes down to it, might be used for some real benefit elsewhere in the County.

If you want to improve pedestrian safety put a pedestrian crossing at either end of Oak Road.

- I have yet to see the hoards of cyclists who are to benefit from this change, the most I have ever seen, at one time on Leeds Road, between Cooper Bridge and Neptune Way is four, two of whom were riding on the pavement rather than in the cycle lane.
- Absolute waste of public money. Months of disruption will at best "save" 3 minutes
  of journey time. Worth neither the time nor the money.
- With no right turn on to Bradley rd there will be too much pressure on Leeds rd with the extra traffic, and even more congestion turning right on to oak rd, and what about HGV's I drive one for a living and from what I can see it will cause chaos turning right on to oak rd, Leeds rd can't cope now travelling away from Huddersfield, so how's it expected to cope continually stopping for the extra traffic turning right on oak rd, and what about traffic turning right out of Tesco express when it's gridlocked, the problem is the cooperbridge roundabout not traffic turning right on Bradley rd
- Take notice please of the villages affected especially Flockton and Grange Moor
- I feel your proposals will be more disruptive and create more polution than already exists, particularly for heavier vehicles. There would be much less disruption if a new motorway junction was created where the M62 passes under the A641.
- Not solving the problem of roundabout after the railway or merging traffic on A62 and road from Mirfield. Road to motorway needs to be dual carriageway. Need a plan of the area to fully understand the layout not just cross- sections..
   Very poor information about your proposals.
- The link road should have been built ie s proper job
   The road system and quality of road is third world.
   Don't compromise or listen to luddites
- The main problem lies with the volume of motorized traffic whether cars, buses, lorries etc, especially at peak times. Walkers, of which I am one, and cyclists are already fairly well served with the current arrangement. I support the preferred option as shown.
- Roundabout plan is good, waste of money to do the bridge widening and messing
  up the Bradley Road junction. If the m62 j25 to 24 oak Road will become the EDR
  for motorway traffic that can fit under the railway bridge. There is nothing that can be
  done to bring this up to the required standard/capacity
- Reduction of some turns at crossroads looks good. Main problem is build up of traffic both ways between motorway and memorial roundabout.
- The proposed changes to Cooper Bridge are good. However the proposed changes to the lights at Bradley junction are a farce. Under the new proposals you expect HGVs and cars to turn right off Leeds road on to Oak Road to access Bradley road. Bearing in mind that there is a new industrial estate being constantly developed at the top of Bradley Road. You may end up diverting HGV traffic through Brighouse as access will be easier. This isn't addressing a problem rather deflecting it to a different area.
- Cannot see how the proposed scheme changes enough of the affected roads to help. Traffic volumes will continue to increase as there are future developments in the area and the proposals only add a few extra meters of new road. Nothing is being planned to remove huge queues to and from M62 and reduce the flooding whenever there is heavy rain.
  - Please restart the plan with completely new roads from Mirflield, Bradley and Leeds Road that create a free-flow system away from Cooper Bridge junction so it can be redeveloped for cyclists, walker's and buses ONLY.

- It is encouraging to see that Oak Road will become one way as it is a difficult junction to exit onto Leeds Road and will be much safer. Also great to see some investment in the recreation area which will be utilised by children and families from the estate nearby.
- I am against the proposals, measures should be taken to reduce or end 'growth' rather than enable it. There is a climate emergency
- Widening the A644 would be helpful to reduce traffic
- I can't see how no right turn from Leeds Rd on to Bradley Road is an improvement. Traffic wanting Bradley Rd. using Oak Rd. will cause long queues on Leeds Rd when wanting to turn right. I have used this junction for over twenty years and I am not sure you appeciate the volume of traffic that turns right at this junction.
- The proposals attempt to improve 3 issues but do not measure what the development will do. Please provide an index to measure the improvements which benefit 1.Environment 2.Community 3.Economy. It will then be possible to judge and compare the second proposal with previous and subsequent proposals.
- Any improvement plan is welcome and long overdue. A scheme that keeps traffic moving smoothly between Leeds Road and the M62 is welcome.
- I have travelled from Mirfield to Bradley, and back, every day for the past 3 years why you are proposing to stop traffic turning right up bradley road coming from cooper bridge is very bermusing. i travel at rush hour, and can't recall any problems getting from the roundabout to the lights and then up bradley road or back again. The main bottle neck seems to be coming from mirfield, towards the roundabout. I feel sorry for the residents of Oak Road, having all that extra traffic going past their homes. perhaps the focus should be on improving traffic flow through the actual round about, and not at the bradley junction.
- I use the Cooper Bridge junction about 80 times a week, 4000 times a year, at varying times of day and night due to my job.
   Having looked at the plans I cannot see it helping much at all. Also spending millions to save two minutes at best, is not feasible. Unless you can reduce or eliminate traffic using Cooper Bridge to travel towards Bradley/ Huddersfield, all the extra lanes will do is provide parking for cars waiting to use the junction. At least 50% of the traffic turns right at that roundabout.

At peak times traffic can queue all the way back to Hartshead Moor services. Added to this the new warehouses that have been built on the A62, despite objections, will vastly increase traffic.

The raising of the Bridge at the bottom of Scout Hill in Ravensthorpe has also increased traffic as it is now a rat run for traffic travelling between M1 J40 and the M62 J25. In particular HGV traffic has massively increased.

Traffic queues from Bradley lights all the way back to Cooper Bridge as well. If there is heavy rain the area under the bridge floods, causing more queues.

The only two options I can see are to either add a road off M62 J25 roundabout going towards Bradley, possibly the roundabout next to Villa Farm Shop that leads down left passing the Asda to Huddersfield. Alternatively a new Junction off the M62 leading to Bradley and the Stadium. I believe a J24A has been previously suggested and would seem the best option. Obviously these are probably a lot more expensive options, however they would remove the need for traffic heading towards the Bradley/ Huddersfield areas to use Cooper Bridge.

Also there would be little to no delays to existing traffic whilst being built.

- At a time when the council says it is short of money, air pollution is noticeably bad and general maintenance of existing roads is poor, I don't think this scheme is the best use of time and money.
- coputer picture a bit confusing
- When are council going to realise there is just too much traffic. Making these
  changes and increasing the local population is only going to make things worse.
   Stop developing and expanding and start regenerating and getting cars off the road
  with better public transport links, off road cycle and walking lanes.
- what are the proposed improvements, would it not help to have a map here? The plans have changed so much it is hard to keep track.
- The congestion at Cooper Bridge is awful, these changes need to happen
- Your aims will not be achieved in the following points;

Congestion - At the present there are 2 areas of congestion your proposal will create 3.

Road safety - risks will be increased by increase traffic flow through a housing estate alongside a children's play area.

Air quality - will be lowered by removing mature trees and reducing green space while increasing traffic pollution.

- The proposed changes to Bradley junction and Oak Road need revisiting they will make access and travel worse for residents in the area.
- As with other schemes in the area in the past, you will spend millions and improve nothing (like Ravensthorpe gyratory as one example of failure), with the amount of traffic the ONLY way, is to send traffic another route, but its a victorian travel network that is never changed, "experts" will convince you that their way is best, but you will waste millions on another failure. mark my words. 45yrs of driving experience in Kirklees indicates that to me. If your ok with wasting public money as you are. then I hope you feel ok with that.
- In the face of the climate emergency, and with no local carbon 'baseline'
  assessment, no proper and suitably enforced and monitored programme of reducing
  highway carbon emissions locally in place, then no schemes such as this which are
  likely to increase levels of motor vehicle movements (the 'induced traffic effect')
  should be carried out whatsoever.
- email submitted, absolutely minimal rearrangement, basically dedicated link lanes, extra junction lanes by adopting narrow lanes, no loss of tree cover, minimal land take, minimal cost, improve flow within current footprint, where's the Carbon Assessment?
- Widening roads to reduce congestion makes no sense due to the well-documented induced traffic effect.https://bettertransport.org.uk/roads-nowhere/induced-traffic Has the climate impact of this road been fully-assessed in the light of Kirklees and WyCA's climate emergency declarations? If so, can the public view these assessments?
  - Since COVID our patterns of travel have changed and so I would question the modelling undertaken for this road expansion scheme. I understand that this scheme will reduce journey times by 3 minutes only. Is it worth the expense and climate impact? Kirklees have no traffic management schemes in place so have not tried to tackle congestion at source.

- I am opposed to this road widening scheme because of the climate emergency. In North America we are seeing extreme heat and forest fires and in London and Europe we have had extreme flooding in the last few weeks. Climate breakdown is happening and my generation and those in the global south who have done least to cause it will suffer the most. I find it hard to believe that local councils are still putting forward such climate-damaging schemes and I am completely opposed to road expansion schemes in a climate emergency.
- This 2021 revised proposal is garbage and a waste of public money. Very poor value for money. How on earth can this crazy scheme be built without causing horrendous traffic delays? It does next to nothing to improve the connectivity between Huddersfield and Mirfield to M62 J25. The A644 from J25 to Cooper Bridge is woeful and totally unsafe for all but motor vehicles. We need a completely new road from J25 crossing over the river Aire, canal and railway line linking on to Bradley Road.

To call this scheme an improvement is just KMC hot air. Iredacted MICE

• The scheme should not go ahead in its current design as it does nothing to decarbonise transport by increasing public transport use and the cycle infrastructure isn't a high enough quality to encourage significant modal shift to cycling. Private car use should be discouraged and creating more capacity will do the opposite of that.

Cycle routes should feel safe with on-road sections only appearing on quiet 20mph roads. Road crossings should be kept to a minimum and there are a high number of crossings in this design whilst heading eastward though the scheme area.

- Great improvement on original schemes. Far less damage to the environment.
- Makes little sense and hinders residents and those travelling locally
- As a local resident, these proposals are going to create a huge inconvenience I will
  no longer be able to easily get to my home or to travel locally, without significant
  detour. I live on the stretch of Leeds Rd, below Oak Road. These proposals will
  mean as well as the issues above, we are also going to get a lot more traffic in front
  of the houses, waiting to turn onto Oak Rd. This will double the amount of
  stationary traffic (previously it was only towards Cooper Bridge). These proposals
  will create idling engines both ways and surely will make the air quality even worse
  than it is!

As a local resident, I do think you should have spoken to us and discussed concerns? These proposals are awful, in terms of impact on those of us already living in a congested area. These plans will create MORE congestion!

# Since the start of the COVID-19 pandemic have your travel patterns changed? Yes - please explain your answer:

- Dont travel in as much now
- Always been a driver but cycle and walk more now
- annual mileage approx. 11000/yr. last year 4000
- as covid restrictions no shopping, social or other none essential travel
- As You're getting past the mini round a bout on Wakefield there is always traffic congestion and to get home from work (Leeds) to come back to Huddersfield to

- give my wife a lift to work has totally changed and I think Cooper Bridge needs improvement.
- At first I did not travel at all, as my son's nursery was closed. Now I am travelling more as my son's nursery is open and the number of days he attends has increased.
- change of workplace
- Changed Job so my need to travel through cooper bridge has increased
- Completely changed business and shopping travel to more local, online, Zoom meetings instead of business travel and will continue
- Complying with gov UK guidelines
- Covid 19 lockdown
- Covid restrictions
- covid restrictions
- Currently working from home so not travelling much
- Currently working from home. Will be going back into the office soon.
- dont leave home very often now
- Don't travel as much, and make more use of my bicycle.
- Don't travel as often as wfh
- Driving less
- Fewer journeys
- Fewer journeys
- fewer work journeys in rush hour
- Going out less and planning journeys to fit together, reducing overall travel.
- Have not used public transport is buses
- Hybrid working arrangement
- I am a student and so have been based at home some of the time.
- I am self employed and have had less work.
- I cycle more now.
- I don't travel as much
- I don't travel outside my home area
- I have been working from home more days than i have been travelling
- I have now moved onto Bradley road
- I have retired and no longer travel this route to work
- I have travelled far less than before
- I have worked more from home so have travelled less
- I only commute in to work three days a week.
- I travel less for work
- I work from home, but still continue to travel through Cooper Bridge regularly
- I work from home, so do not travel to work anymore
  - I work from home.
  - I work from home. However, i live on Oak Road. I travel to mirfield for work.
  - Less car journeys, more by bicycle
- Less frequent journeys
  - less journeys and staying local.
- less need to travel
- Less travel
- Less travel

- Less travel
- less travel
- Less travel due to covid restrictions
- Less travel for business
- Less travel in general
- Less travel into Leeds for work
- Less travel overall during most severe Covid restrictions
- Less travel to my mum in Leeds
- Less use
- Lockdown
- Lower employer demands
- Made fewer journeys. Expect to get back to daily use.
- Making fewer journeys. Essential journeys usually on foot. Occasionally by bus or train. Fewer journeys outside Huddersfield in this direction.
- More work from home
- My work pattern changed
- New job so travel through Cooper bridge twice a day Monday to Friday
  - No longer commuting regularly to work working from home
- No longer commuting to work
- No longer go shopping or to football training and matches.
- No longer going on day trips or shopping trips, mostly starting through cooper bridge
  - No longer travel to work now working from home
  - No longer using the bus.
  - No longer work from the office in Leeds
  - No longer working in this area
  - Not as much travel through
  - Not driving as much. But it is increasing now
  - Not going out much
  - Not travelling
  - Not travelling as much
  - Not travelling quite as much, noticed how much easier it is when there are not as many cars on the road.
  - Not travelling to workplace
  - not using the car as much, cycling on e bike more.
  - Not visiting relatives and friends as frequently, but will hopefully soon return.
- Not working as much
  - Now 3 days a week
  - Now work at home so don't need to go in to Huddersfield as often
  - only travel when i need to
  - Only travel when necessary.
  - Part furloughed so varies per week. Plan to return to as before.
  - Reduce travel due to lockdowns
  - Reduced but increased recently
  - Reduced days going to work and back and working from home instead.
  - Reduced journeys because of travel and Covid 19 restrictions.
  - Reduced travel considerably.
  - Reduced usage by half.

- Restrictions affected regular trips.
- Restrictions placed by the government to stop the spread of covid
- Restrictions to cricket facilities.
- Retired so being shielding
- Since the start of the pandemic i have worked from home and have not visited friends and family so have traveled a lot less
- Some days I work from home
- Stayed at home, video call
- Staying at home and only going out when necessary
- Staying at home less driving
- Stopped travelling to and from other towns cities, stopped travelling to meet up with friends.
- Stupid question, everyone's travel pattern has changed
- The lockdown has kept me at home.
- Town haven't played
- travel less
- Travel less for work
  - Travel to work only
  - Travelled from Mirfield to Halifax and back every day for work, now home based so only travel once a week
  - Travelled less through lockdown
  - Travelled less, used only one car, cycled more.
  - Travelling less as per government guidelines
- Try not to travel unless necessary
  - Try to minimise journeys because of traffic congestion and covid responsibilities
  - Used it less as I was working from home 1 2 days out of the week.
  - Using the car and therefore this road lesx
- Walk more
- Was not able to visit family
- WFH
- WFH since first lockdown
- Work and visit AA Meetings
  - Work from home
  - Work from home 2 days per week
  - Work from home, travel less
  - Work more at home
  - Work more from home
- Worked from home up to December 2020, now retired
- Working from home
- Working from home
- Working from home and using online shopping more has reduced the need to use the car.
- Working from home dor some of the time
- Working from home mainly
- Working from home more
- Working from home so less travelling
- working from home, no need to drive to Huddersfield

- Working from home, no need to travel
- Working from home.
- Working from the office only on one day per week but this may increase as restrictions ease

# What is your main reason for travelling through the Cooper Bridge area? (Other - please specify)

- Access to junction 25 of M62 or travelling along A62 to get to huddersfield
- All of the above
- Caring duties
- Childcare
- Deliver to area
- going to Brighouse
- I live near Cooper Bridge and also I commute to go to work
- Just passing through.
- Mix of shopping, visiting family and visiting leisure facilities
- Travel through the area.
- travelling thru en-route to Brighouse
- Visiting friends, work, leisure. All of them can't choose
- Visiting listed buildings
- Walking and cycling for leisure and recreation
- Work related (HGV driver)

# **Appendix B: Emails**

Redacted: Any information that could potentially identify an individual has been redacted from the content of this report to retain anonymity, and best practice data handling in line with our privacy statement. Redacted information includes: names, address and contact information. Where this information is relevant or necessary for a timely response to have been provided (emails), this information has been given freely, however redacted for the purposes of this report only.

Please also note that these comments have been copied verbatim from their source and have not been altered, updated or amended.

21 sets of email correspondence were received during the consultation period.

| No.  | Email Content  | Response   |
|--|--|--|
| Good evening, Please could you let me know if in the proposed plans there will still remain road side parking for the residents who live on leeds road. Kind regards | Thank you for your email.                              |  |
|  | side parking for the residents who live on leeds road. | Yes, there are no plans to change the current on street parking arrangements along Leeds Road. |

| 2a | Hello Just looking at the cooper Bridge proposal and I have a question about the cycle path. Will this be like the greenway/route 66 ie off road? If so has any consideration been made for horse riders? Many thanks   | As part of the A62 to Cooper Bridge project we have included segregated cycling lanes throughout the majority of the design, this means the cyclists will be separated from both traffic and pedestrians in most areas by a kerb. However, there some short areas where there isn't enough space to accommodate this and the pedestrians and cyclists will share the same space. Whist the lanes are mainly separated from traffic this will not be a greenway route and the cycle lanes mainly follow the edge of the road and will not permit horses.  We are separately developing plans for a Bradley to Brighouse greenway cycle route which is designed to integrate with this highway scheme, this was consulted on separately and we are now refining our designs. |
|----|---|--|
| 2b | Thank you When you say you are separately developing a Bradley to brighouse greenway cycle way, will this be horse friendly? Thanks very much   | In developing the Bradley to Brighouse Greenway, our partners, the Canal and River Trust took the position of specifically precluding horses from the canal towpath as they considered the route would not provide adequate space for them to use it safely. We are therefore not proposing to negotiate with the private land owners over which adjacent elements of the route cross to allow and encourage use by horses.  |
| 2c | Very disappointing  | N/a  |
| 3  | Dear [redacted], I have received information from my Engineers of your proposed scheme at the Cooper Bridge. As far as Northern Powergrid are concerned as a Statutory Utility we have to protect our assets and ensure that the electrical network in and around the area is not compromised and ordinarily with developments of this nature as a standard procedure if this is a DCO or CPO we list a formal objection. This is purely as a means of protection and to ensure that the developer engages with our Engineers to assess the | Thank you for your email, yes that is correct. We have also separately engaged with all Statutory Undertakers to make C3 enquiries.  Kind regards, [redacted]  |

|            | implications and affect, is any on our apparatus. In this respect this appears from reading through the web and the information received from our Engineers that you are seeking opinions on the scheme and that your scheme may be in its infancy. Would this be right so we can consider what our next steps should be? I look forward to your reply, Kind regards,  |  |
|------------|--|--|
| <b>4</b> a | Hello The option of Oak Road is too dangerous but a better option would be to introduce traffic lights at Lower Quarry Road to access a contra-flow lane on the other side of the road next to the cause-way to Bradley Road with traffic lights at Upper Quarry Road to allow access back to the normal side of Bradley Road.  Traffic coming down Bradley Road to then have a direct lane on to Leeds Road there then would be three lanes past Lower Quarry Road towards Leeds.  Traffic then from Leeds or from Bradley Road would not be involved in the main lights at Colne Bridge Road. There is room to achive this.  Regards | Thank you for your email.  Unfortunately we're unable to understand the design you are trying to describe, please feel free to submit a sketch to us either by email to yourvoice@westyorks-ca.gov.uk or by post to FREEPOST Consultation Team (WYCA) (no stamp required).   |
| 4b         | I have attached a drawing of my suggestion for Bradley Regards   | Thank you for your suggestion. A contraflow is certainly a novel solution for which to accommodate the displaced right turn from Leeds Road onto Bradley Road. Whilst technically a contraflow is feasible it does have the disbenefit of the introduction of another two sets of traffic signals at both Upper and Lower Quarry Roads. These two additional traffic conflicts are undesirable within a coordinated traffic signalled network making the smooth journey from one set of traffic signals difficult to achieve. Furthermore contraflow lanes are unconventional so much so that they do raise road safety concerns for all road users but in particular pedestrians. The introduction of a further traffic movement on Bradley Road will be confusing for all. |

|   |  | The need to displace the Leeds Road right turn to Bradley Road onto Oak Road is to create more vehicular capacity at the main junction. The use of Oak Road achieves this aim.   |
|---|--|--|
| 5 | l've got a few questions after looking at the proposed plans for the Cooper Bridge and Bradley Junction scheme.  - Will this scheme be redesigned again to meet LTN 1/20 as it currently fails on comfort, directness, and using advisory cycle lanes on a 40mph road?  - Have the cycle routes from Huddersfield towards Roberttown been considered in this design as it requires a bicycle rider to take 11 separate road crossings?  - Will the cycle routes have sensor loops for the crossings or will bicycle users be required to press beg buttons? How long will the wait time be and will they be given priority?  - Why are drivers expected to cross a cycle lane to use parking bays instead of putting the cycle tracks on the other side and thus giving the safety of segregation?  - Why aren't continuous footways/cycle routes utilised?  - Are the cycle stop lines put ahead of vehicular stop lines to allow them to be seen by drivers or to clear a junction before turning traffic?  - Is there access to the bi-directional cycle route between Mirfield and Cooper Bridge roundabout if joining directly from the bus lane on the A62?  - Would you be comfortable with your 8 year old child cycling this route?  - Why aren't bus lanes continues through this route where the space allows for multiple lanes when they move far more people than lanes for single occupancy vehicles?  Thanks | The scheme design is currently at an outline stage, subject to securing funding to proceed with the scheme the detailed junction designs, signals design and timings will be developed in the next stage and presented at a future consultation.  The scheme aims to improve facilities for both pedestrians and cyclists where feasible, where possible we have kept cycling facilities away from parking bays, this is reflective on feedback received during earlier engagement with the public. However in some locations there is insufficient space to provide fully segregated facilities and this is reflected in the design, again we will keep these elements under review as the design progresses and we undertake more detailed surveys.  Unfortunately, space constraints have prevented the inclusion of a dedicated bus lane throughout the extent of the scheme. However the scheme aims to improve journey times along this section of the A62 corridor, bus services will benefit from the journey time savings delivered by the scheme, additionally we will be incorporating Intelligent Transport Systems (traffic signals) which will allow buses to be prioritised at junctions. |

| 6 | Following the Live Stream session re. Cooper Bridge  Question/clarification for [redacted] please.  I logged on to the live event and did ask a question, [redacted] advised that existing parking outside the Leeds Road houses immediately prior to Oak Road would now be retained. (These are the 9 houses coming from Huddersfield, houses with front gardens same side as and just before Oak Road), however, I have just revisited the scheme drawing on the Your Voice pages, and the existing parking is not shown.  As the houses are a row on their own, I would appreciate further reassurance (on behalf of my neighbours), that our parking has not been overlooked. Is there in fact a more up to date drawing that needs to be uploaded to the Your Voice website?  Many thanks. | Apologies for confusion on the live event, we understand the area you are referring to now (on the live event we thought the reference was to the parking along Leeds Road between Oak Road and Bradley junction). You are correct that the current plans do not show on-street parking in this location. We will review our designs in this location to establish if we can accommodate additional parking there. |
|---|---|--|
| 7 | As a resident of oak road my concerns are reduced road safety as children's play area opposite, reduced air quality, increased noise from excessive traffic including buses and wagons using oak road, reducing the value of my property, and I would expect the council to install triple glazing for the noise, at no cost to the home owners.  | Thank you for your email. Our designs are currently at an early stage of development, as we progress the scheme we will explore the possibility of introducing traffic calming and/or a reduced speed limit to Oak Road. We will also undertake further environmental assessments, which we will publish during our next consultation.   |
| 8 | We are opposed to any increase in road space given the ambition of the Combined Authority to reduce the use of cars by 27% by 2038 and therefore consider this scheme to be a waste of public money. We appreciate the air pollution generated by queuing cars, but foresee this reducing as more electric cars are bought. Although electric cars still emit particulates, we assume this will not be a problem for cars queuing. Most additional road space generates new traffic and in the long term this will make the traffic volumes across the wider area worse and lead to new congestion  | Many thanks for your comprehensive response, we will include this in our analysis of the feedback received and where possible use it to inform our design as we progress the scheme.   |

points elsewhere.

Any new road built generates additional traffic, which in turn will lead to more carbon emissions. The SACTRA report 'Trunk Roads and the Generation of Traffic' (SACTRA, Department for Transport, 1994) said in its Executive Summary in para 10 "Considering all these sources of evidence, we conclude that induced traffic can and does occur, probably quite extensively, though its size and significance is likely to vary widely in different circumstances". They estimated an additional 10% of traffic is generated in the short-term and 20% in the long-term.

More recently, the Department for Transport published "Latest Evidence on Induced Travel Demand: An Evidence Review" (WSP and Rand Europe, Department for Transport, May 2018) which endorsed the conclusions of the SACTRA report and pointed out that induced or generated traffic was more likely in situations where congestion was currently prevailing.

We are concerned about the road widening beneath the trans Pennine railway bridge and the impact this may have on the trans Pennine railway line. We would like to think that any disruption caused to the railway will be integrated within the plans to upgrade this railway line led by Network Rail.

We welcome the additional provision for both pedestrians and cyclists.

We note the alternative plan involved removing the roundabout. We prefer this option as roundabouts are not easy places for pedestrians to cross and take up more land space.

The scheme is on balance perhaps better than the earlier proposal to build a new link road from Bradley towards the A644 and M62 Junction 25, but it does involve expansion of the Cooper Bridge Junction's footprint and significant encroachment onto existing wooded green space. There are issues of concern around both Bradley and Cooper Bridge junctions.

# **Bradley Junction:**

Residents of Oak Road will see an increase in traffic due to the rerouting of right turning traffic away from Bradley Junction and, due to the introduction of a one way system to cope with the resulting extra traffic on this narrow road, will suffer the inconvenience of detours in order to access their road. It would seem that residents of Bradley Road, between Oak Road and Bradley Junction, no longer permitted to turn right at Bradley Junction, would also be required to make significant detours for some journeys, adding to traffic on other roads, for instance, having to turn down Colne Bridge Road if coming from Cooper Bridge, then double back and cross the junction to access houses on the left of Bradley Road in the Rastrick direction near to the junction. It has been stated that residents of Leeds Road between Oak Road and Bradley Junction will need. if travelling from Cooper Bridge or Bradley Road, to continue past their houses to Brooklands, further along Leeds Road towards Huddersfield, then turn round and return to their houses back along Leeds Road. There are doubtless other examples of detours being required of local residents as a result of these changes.

The addition of better pedestrian and cycle facilities around this junction however is to be welcomed. The separate proposed Bradley to Brighouse Greenway is a much needed addition to active travel opportunities and connected with improved cycling facilities around Bradley and Cooper Bridge junctions will make safer, and hopefully encourage, cycling between Brighouse and areas such as Mirfield and Dewsbury.

#### Cooper Bridge Junction:

Widening of the railway bridge (or more correctly, widening of the road under the existing two bridges) will presumably require a fairly lengthy closure of the

Calder Valley Main Line railway, while new abutments and a longer bridge are constructed. This may not be an issue if the work were to coincide with the Trans-Pennine Route Upgrade, which may require a closure of the section of line over the bridge during the works, even though this section is not directly a part of the upgrade.

Addition of segregated cycle lanes is welcome and should improve safety (there are currently shared pedestrian and cycle facilities at the junction) and the increased capacity at the junction will hopefully improve bus reliability by reducing congestion. However, the increased capacity in itself may well increase the amount of traffic opting to route via the junction as mentioned above. This effect of increased road capacity is borne out by experience elsewhere and such extra capacity is being created both through the junction and along the A62 towards Huddersfield and through Bradley Junction.

The stated aim to support housing growth may result in even more traffic using the junction, the A62 and the A644 in future and we would stress that dramatic improvements to public transport provision in the area is needed as a matter of urgency. There is practically no public transport provision on the A644 corridor west of Cooper Bridge, either by bus or rail. Such rail services that exist are sparse and do not connect Dewsbury with Halifax for example. There is no bus service between Dewsbury and Halifax. Some of these issues may be addressed by the introduction of mass transit in West Yorkshire, but this is some way down the line.

#### Dumb Steeple:

Not a transport issue, but the Grade 2 listed, thought to be 18th century, obelisk known as the Dumb Steeple, rendezvous for Luddites in 1812 on the night of their attack on Cartwight's Mill at Rawfolds,

|     | and slightly repositioned some years ago during an earlier remodelling of the Cooper Bridge junction is, according to the scheme presentation video to be relocated yet again, apparently to the north side of the new junction, even further away from its original site. Hopefully it will not be silent witness to ever increasing traffic for the next 200 years!  |  |
|-----|--|--|
| 9   | What has happened to the Brighouse -<br>Bradley greenway? Should finished by<br>now but not even started yet   | Emerging schemes in development for Brighouse and Bradley have necessitated a redesign of a elements of the scheme, and it is now intended to be on-site winter this year.   |
| 9a  | Thanks for the update.   | N/a  |
| 10  | Dear Sir/Madam  Thank you for your consultation with regards to the A62 to Cooper Bridge scheme.  Please find comments from the Canal & River Trust attached. We hope you find these of use.  Please note that Cooper Bridge crosses our Navigation, and the Trust would therefore welcome the opportunity to discuss further at the most appropriate moment, as the works could significantly impact the environment and visual quality of our waterway below the bridge.  Kind Regards [redacted] Area Planner North East, Canal and River Trust | Thank you for your feedback, which we will consider as we develop the design for our scheme. We will be in touch separately to arrange a meeting to discuss further in due course.   |
| 11a | Hi I have a few questions.  How do we know how this will impact? As an example, yesterday I drove home to Mirfield and the queue started on the m62. It takes typically 10/15 minutes to get the 2 miles from the junction to stocks Bank Road. What analysis has been done to understand current traffic vs the   | We have assessed the impacts of our proposals in accordance with Department for Transport guidance, we will continue to update our assessments as we progress the design of the scheme. We will publish the results of our final assessments at a future consultation. We have used the Kirklees Transport Model to forecasts the impacts of the scheme. |

expectation and also pollution levels for residents? Also any traffic monitoring - when was this done?

We often see Stocks Bank Road being used as a cut through - drivers come down Huddersfield Road, see a queue and drive up Coppin Hall onto Stocks Bank. Will anything be done to deter this?

Has consideration been made to the footpaths across Leeds road - at the end of Stocks Bank Road, and also behind the 3 nuns - lots of local people cross this busy road to get to the footpaths.

Finally my main concern about this traffic has been bad for some years. Its
amongst the most polluted roads in
England! Yet more and more
development has been allowed including
the massive warehouses up the road.
How will we be guaranteed that this won't
come back to bite us - that more planning
is accepted as infrastructure is better?
These changes are to improve the
situation not more make it temporarily
better until more building is done!

**Thanks** 

This is a model, developed initially in 2015 and updated in 2019. It is based on observations of traffic flows and travel patterns across the Kirklees district. The majority of the data for the model (Traffic Counts and Roadside Interview Surveys) were collected in 2015 with some additional traffic counts around the Cooper Bridge area in 2019 so that the model could be updated in this area and made ready for assessing this scheme. The model takes account of the volume of car and freight trips and the routes used by these trips. The model represents the existing situation and then forecasts into the future, taking account of changes in land use, car ownership etc as well as changes to the highway network. This data is then used to also predict the changes in air pollution.

The Councils adopted Local Plan sets out the requirements to provide the jobs and homes we need over the plan period, the location of these homes and jobs has been considered through the process of the local plan. The plan contains lots of policies designed to help tackle air quality and climate change matters to promote sustainable development. The provision of new infrastructure to accommodate this growth will help both relieve congestion and improve air quality. Alongside the planning approach is the government and Councils commitment to move to decarbonise the economy and the transport we all use.

Hi

Thanks for your response. I understand what 'as is' traffic data is being used, but still don't understand what the 'to be' will look like - are you saying this is what will be published at a final consultation? Do we know when this will be?
I understand you points about the local plan, but am still not sure how we ensure these changes are done to improve current situations, not to accept more housing. What does the local plan run to and how does this feed into any future local plans?

I can't see any response to my other points:

We often see Stocks Bank Road being used as a cut through - drivers come down Huddersfield Road, see a queue and drive up Coppin Hall onto Stocks Bank. Will anything be done to deter this?
Has consideration been made to the footpaths across Leeds road - at the end of Stocks Bank Road, and also behind the 3 nuns - lots of local people cross this busy road to get to the footpaths.
Thanks and regards

Yes we will be updating out traffic assessments as we develop our designs to ensure they reflect the final proposed scheme, once these are completed we will hold further a public consultation and present the results of our assessments. This is expected to be in the second half on 2023, but we will publish details of exact dates and how to take part closer to the time.

The scheme does aim to both improve existing congestion, but also support the economic and housing growth in the area, the current Local Plan covers the period to 2031. As previously explained our modelling forecasts in to the future taking account of, amongst other factors, expected changes to land use, this is informed by the allocations included in the current Local Plan.

The scheme in its current layout provides an additional lane towards Cooper Bridge between the Three nuns junction and Cooper Bridge, when coupled with the left flow link towards Huddersfield at the new Cooper Bridge roundabout this will help traffic travelling from Mirfield/Leeds to flow more smoothly through Cooper Bridge helping to reduce congestion. This should also help to reduce the need for people to rat-run through Stocks Bank, although no improvements are currently proposed on Stocks Bank Road itself. This is something we can consider further as we progress the scheme.

The scheme also includes the provision of new pedestrian and cycle crossings both Huddersfield Road and Leeds Road at the Three Nuns junction, to enable both roads to be crossed.

11b

| 110 | Hi  I've not had a response to the below. Also to add a further question.  How will any proposed changes be reviewed holistically vs the proposed railway upgrades in terms of delivery planning? I'm concerned that alternate routes will be impacted at the same time.  Thanks very much  | We have already met with Network Rail regarding their plans to upgrade the Transpennine Route and we will continue to work with them throughout the development of both projects to enable us to coordinate our respective construction activities with a view to minimising disruption to the local road network as much as possible.                                |
|-----|---|---|
| 12  | I am under the impression that Kirklees   | As detailed on the scheme webpage earlier proposals to deliver a link road in the Cooper Bridge area have now been eliminated due to the scale of the environmental impacts, however we have now developed a new design to improve Cooper Bridge and Bradley junctions. The details of our latest design can be found in the Documents section of the scheme webpage. |
| 13  | I can not understand in times when climate change and pollution through carbon emissions are supposedly on world agendas. Kirklees wish to widen roads and get even more traffic in one place. Widening very rarely works creating just bigger car jams. Getting less traffic on the roads would be a more sensible goal. And guess what more mature trees to be felled. Every single mature tree is worth more than the planting of a large amount of saplings. And just to save a few minutes. I am disgusted by the way our wildlife trees and fauna and greenbelt areas are treated. And yes I do sometimes use the cooper bridge route to get to Leeds and would rather sit in traffic than see more and more of precious wildlife eaten up. | NA - this is a statement not a question, no response to be provided   |

Please find attached and below, input to the A62 to Cooper Bridge Corridor Improvement Scheme consultation.

I commend WYCA and KC for acknowledging the need to conserve established woodland, mature trees and habitat, as No1 priority in redesigning the proposed A62 Cooper Bridge Scheme.

I broadly support the case made by Action for Yorkshire Transport and Huddersfield Friends of the Earth. Any scheme that encourages traffic growth is contrary to CERP.

- 1. I note that the proposal has not published a Carbon Impact Review and thus Officers, Councillors and Public cannot make an informed opinion.
- 2. I note that no supporting evidence is provided for the traffic case. In the absence, I note traffic statistics for another route into Huddersfield, that Department for Transport traffic flows (A629, M62 to Huddersfield), (1) show that Annual Average Daily Traffic (AADT) peaked in 2005. The latest official count pre Covid, showed, about 74% of the highest figures, i.e 26% reduction since 2005.(5). While the figures wont be exactly the same for this scheme, in the absence of evidence, the trend could be reasonably expected to be in the same order of magnitude.
- 3.Covid has changed the whole pattern of work and commuting. Many businesses and employees see this as an opportunity to enhance the sustainability of business arrangements, a positive outcome. The likely long term 26%+ reduction in commuting (2) and the effect on pollution reduction of the expected widespread switch to electric vehicles was seemingly not considered in justifying the scheme, now outdated by a changing world.
- 4. Construction will have a very significant carbon footprint, not disclosed or seemingly considered at all. A detailed breakdown of the carbon footprint is

Thank you for taking the time to share your views. We will include your response in our analysis of the feedback received and where possible take account of comments made. We will publish further detail at future consultations.

14

needed. There is no commitment to waste reduction and re-use in the construction. Construction represents about 40% of UK waste. The scale of unnecessary junction alteration is a poor reflection of delivery of CERP, an unsustainable extravagance.

- 5. While the scheme now proposed is an improvement over the former proposed scheme, given the likely traffic statistics and construction carbon footprint, only a minimal scheme optimising smooth traffic flow, is justified, such as a simple dedicated link bypassing the junction, to the A664 Wakefield Road and minor changes to junction management to smooth flow. Optimised lanes under the bridge, without bridge widening, with narrow lanes, appropriate as traffic calming and anyway slow due to the junction proximity. A modest pedestrian and cycle tunnel through the embankment would separate these from traffic and free up lane space at minimal cost and disruption. The land take of the scheme is unnecessary.
- 6. The lowest intervention, lowest carbon design, ideally very simple, to the Colne Road junction in order to smooth flow, is all that is justified.
- 7. I am PhD Environmental Scientist and Engineer, former diagnostics engineering design technician, with Ford of Europe.
- (1)https://roadtraffic.dft.gov.uk/manualcountpoints/47404

(2)

https://www.financialreporter.co.uk/financ e-news/working-from-home-to-remainpermanent-for-a-quarter-of-financialservices-employees.html

# [redacted]

**Environmental Scientist and Engineer** 

15

The proposed road plans are based on the brief to improve the flow of vehicular traffic through this part of Kirklees. In line with government requirements new infrastructure has also been included to improve conditions for cycling and walking. These latter measures are, Thank you for taking the time to share your views. We will include your response in our analysis of the feedback received and where possible take account of comments made. We will publish further detail at future consultations.

however, secondary to the priority of improving the flow of motor vehicles, and, as a result of this, the plans for cycling and walking are often compromised.

The net effect of this brief is that drivers of vehicles will be encouraged to use their vehicles through Cooper Bridge because there will be less hold-ups. However, the probable result of this is that the numbers of vehicles using these roads will begin to increase. More drivers will use their cars on these roads because the road improvements and negate the initial benefits.

This is to contradict the public statements policies of West Yorkshire and Kirklees which seeks to reduce car use.

Reduction of private car use would be a more sustainable way of improving traffic flow but to do this there needs to be attractive alternatives for individuals who would otherwise use their car.

Making attractive alternatives requires transferring the large amounts of finance designated for road building projects over to projects for Active Travel and Public Transport. By doing this the council would be proceeding in line with its WY 2040 Transport Plan.

Countries, such as The Netherlands and Denmark, that spend large amounts of money on infrastructure that encourages Active Travel do so with the knowledge that the large numbers of people using bikes instead of their cars and are helping to keep car traffic flowing more freely.

# A62 to Cooper bridge scheme

As ward Cllrs representing the Ashbrow ward we are very much aware of the need for road improvements in the area. The current road network is overstretched and leads to queues on Bradley Road and Leeds Road which has led to air quality issues in the past. We are also aware of the wider impacts of congestion on Cooper Bridge leading to the M62 junction. For these reasons we are supportive of finding ways to improve the road network to make it fit for purpose, particularly in the light of planned housing development.

However we do want to raise some concerns with the scheme as put forward; Oak road

- There will be a negative impact on residents of Oak Road due to the increase of traffic caused by the redirecting traffic from Cooper Bridge to Bradley Rd via Oak Rd. whilst making this a one way system will stop two-way movements the overall impact will be a net increase of traffic for residents.
- Improvements to pavements, parking, cycle path and park upgrades are welcome but we still be believe the overall benefit is a net negative. Creating a busier road from where the park is accessed is not desirable.
- It's not clear from the plans what the benefit of directing cars from via oak road is. There is no assessed option for direct access from Leeds Rd to Bradley Rd (as now). We would expect to see an alternate option without the redirection via Oak Road to see what this could achieve.
- Our preference would be a scheme that does not divert traffic via Oak Road.
- We need to consider the volume of traffic that will need to queue in lights on Leeds road to turn in Oak road, as this could cause congestion.

#### Leeds Road

Has consideration been given to whether a right turn from Leeds Rd into Colne Bridge Road could be accommodated? This would reduce traffic

Thank you for your email. Officer from Kirklees Council will be in touch with you to discuss the points raised in the email.

16

down oak road or having to U-turn at Cooper Bridge.

 The negative impact on residents living on Leeds Road (between Oak Road and the junction of Bradley Road) should be noted. They will no longer be able to access their property from the Cooper bridge direction and will have to turn in Brooklands.

### Cooper Bridge roundabout

- Do we have specific analysis of the direction of travel for vehicles using Cooper Bridge? If so has a relief road been considered for traffic from the M62 heading in the direction of Dewsbury been considered as an alternative to reduce the demand at Cooper Bridge.
- Future Housing development
- The original scheme put forward for a link road across to the M62 junction was predicated on the basis that a scheme of that scale was required to meet the future housing demand outlined in the Kirklees Local Plan. Since then we have seen a new development at the Bradley Business Park and additional housing planned in the surrounding area due to the Calderdale local plan. Whilst these improvements may increase capacity in the road network it's not clear that they are of the scale required to deliver the Bradley housing allocation in the local plan. Whilst this not be directly linked to this scheme I think we need to understand whether this is the only plan that is expected to be delivered to support the housing plan. We do not consider that the benefits to the road infrastructure would be the same as the previous plan so would be concerned if it was viewed that these improvements could support the same level of house building.

### Public transport & active travel

- · We welcome the inclusion of walking and cycling infrastructure into the scheme. However, it needs to be ensured that these provisions are joined up and holistic, taking into account existing infrastructure and planned improvements (i.e. the Bradley to Brighouse Greenway).
- Whilst not directly linked to the scheme,

## A62 to Cooper Bridge Corridor Improvement Scheme public engagement report

| the need for public transport improvements to reduce the reliance on personal vehicles needs to be considered. Improvements in public transport would support the reduction in congestion (and pollution). Bradley Road in particular is poorly served by public transport with no regular bus services in place. |  |
|---|--|
|   |  |
|   |  |
|   |  |

Kirklees Cycling Campaign Submission (17 July 2021)

1. Kirklees Cycling Campaign welcomes many of the proposed improvements for cycling and walking in these plans. We do, however, wish to propose improvements to be made in this scheme as listed in our detailed comments below.

#### Overview

- 2. This is a significant scheme at a critical road junction and major gateway to Huddersfield. It is vital to ensure that the scheme is developed through a rigorous consultation process.
- 3. In our response we have taken into account that there are three large-scale development proposals, on allocated local plan sites that are well advanced in the planning. These will generate very large numbers of trips and will have a significant traffic impact on the roads and junctions within this scheme:

• Bradley Park, 4,000+ houses with all vehicle access to Bradford Road and Bradley Road:

- South Dewsbury Riverside, 4,000+ houses south of Ravensthorpe
- Clifton Park, a business park with access to A644, between M62 junction 25 and Brighouse town centre.
- 4. Master planning of these proposals is essential to ensure that as much active travel infrastructure as possible is put in place before significant development has taken place.
- 5. It is one of several schemes known to be under development, yet there is no indication of any linkages or interconnectivity between these schemes, notably A62 Huddersfield ring road to Fieldhouse Lane, A644/A653 Mirfield to Dewsbury to Leeds, and most critically the Brighouse to Bradley Greenway.
- 6. The focus of the Cooper Bridge scheme appears to be to increase

Thank you for taking the time to share your views. We will include your response in our analysis of the feedback received and where possible take account of comments made.

We will be in touch in due course to discuss your feedback further.

17

highway capacity to enable vehicular traffic to move more quickly through the principal junctions of Cooper Bridge and Bradley Road, thereby reducing journey times.

- 7. We question this time-honoured approach, which is also challenged in the draft decarbonisation strategy of Transport for the North. Our contention is that given what we now know about climate change and the urgent need for large and meaningful steps, rather than gestures to be taken, a different set of priorities are needed.
- 8. Put simply, investment in and improvement to the highway network should aim to reduce car usage in favour of greater use of public transport (which is severely affected by congestion) and Active Travel. This would contribute to reduced congestion, less delays and less air pollution, contributing to achieving the reduction in greenhouse gas emissions.
- 9. The current consultation document implies an order of priority, with Active Travel and improved air quality having the least priority. We content that every highway scheme should do two things well:
- support public transport by prioritising buses over other vehicles, provision of bus stops with well designed shelters and real time information, and where relevant, improved access to bus and rail stations.
- prioritise Active Travel by the provision of continuous, segregated cycle lanes which meet national standards in accordance with LTN 1/20, priority for cyclists at signal controlled junctions, and controlled crossings to link cycle routes across main roads. Where opportunities exist, off road routes should be developed to provide alternative, safe routes.

Cooper Bridge consultation detailed comments response

10. Kirklees Cycling Campaign is particularly pleased to see the segregated cycle tracks replacing the currently shared footway route. The following are improvements we propose:

Re: LTN 1/20

11. We do not think that the plans always manage to meet the design standards set out in LTN 1/20 particularly with regard to the principles of "Direct, Safe, and Comfortable".

Direct Routes for Cycling (LTN 1/20 4.2.7): the cycling route through the length of the scheme heading from Huddersfield to Leeds makes 12 stages of road crossings:

- Crossing Oak Road
- A62 to 2-way cycle track
- Right turn lane off Colne Bridge Road
- Back over the A62
- Bradley Road to refuge
- Bradley Road to White Cross Inn
- Cooper Bridge Road northbound
- Cooper Bridge Road southbound to twoway cycle track
- · Huddersfield Road westbound
- Huddersfield Road eastbound
- Leeds Road westbound
- Leeds Road eastbound
- 12. By contrast a bicycle taking priority on the road as part of normal traffic would only have to go through four junctions, and it illustrates that the plans to encourage cycling do not measure up to some of the claims associated with the scheme. We are of the opinion that more can be done to address this issue of Direct Routes for Cycling.

Comfortable (LTN 1/20 4.2.14):

13. Bicycles should also be treated as vehicles, not pedestrians. There are road crossings required for bicycles that could be picked up by sensor loops, prioritising the movement of bicycles over other motor vehicles. A good example of this can be found on Stretford Road in Manchester. Here lights are timed to

allow bicycles to cross without the need to stop.

14. Despite the encouraging council statements to the public, only one, out of a potential 12 side roads, is indicated in the plans to be continuous footways and cycle tracks.

### Safe (LTN 1/20 4.2.11):

15. There is a significant lack of protection through some busy road stretches on this scheme. For example, there are no improvements in Bradley Road for people travelling by bicycle in either direction. The inadequate advisory cycle lanes remain and there appear to be no plans to improve the situation.

Cooper Bridge Plans and their integration with the wider Active Travel Network 16. It is important to see the plans for Cooper Bridge within the wider context of a West Yorkshire Active Travel network. It allows one to see whether these plans help to create good links for cycling and walking.

### **Local Canal Towpaths**

17. We are disappointed that there is no recognition of the potential of the Calder Hebble navigation toward Mirfield and of the Huddersfield Broad Canal towards Deighton and Huddersfield. The Cooper Bridge plans have the potential to be a hub linking these active travel routes and we look forward to future council plans for the surfacing of these canal routes and integrating them into the local active travel network.

Bradley to Brighouse Greenway link to Calder Valley Greenway at Leeds Road 18. We are of the opinion that the plans for the link between Upper Quarry Road and Brooklands on Leeds Road (CVG) need to be improved. This is particularly important in the area of Bradley Road and Oak Road. Good infrastructure needs to be designed for safe crossings and for the right turns.

19. We do not think that shared-space and advisory cycle lanes are appropriate for Bradley Road.

Housing Development at Bradley Park 20. As we observed in the introduction, the proposed large housing development at Bradley Park will increase car use in the area, even if there are measures introduced to make active travel an attractive alternative.

21. We look forward to discussing the finer details of this scheme with you at a later date and collectively invite all involved in the planning of this scheme to ride through the site with us and discuss the planned changes.

Cooper Bridge Cycling Provision:
Detailed Design Notes
22. Though there is clearly much to yet
be developed with this design, we would
be happy to contribute on the finer details
at a later stage.

- 23. The number of crossings could be limited by keeping the cycle tracks on the correct side of the road. For example, on Leeds Road between Oak Road and Bradley Road where access to parking is required, a cycle track can be placed on the footway side of the parking with a small buffer allowing bicycles to be safely separated from motor traffic whilst still limited the possibility of 'dooring'.
- 24. Alternatively a 2-way cycle track could be maintained all the way from Oak Road to the A644 junction at Miller and Carter with additional improvements to the crossing facilities at Colne Bridge Road.
- 25. Advisory cycle lanes outside 1265 to 1285 Leeds Road and on the opposite side between 1000 and 980 are of doubtful value. Cycle routes should be designed to provide safe space for people between 8 and 80 years old. In areas where cycle usage is generally high, it is

the age groups of 8-18 and 65+ that cycle the most. As a result, the question should be asked whether the design provides a space safe enough for a competent eight year old to ride. In our opinion an advisory cycle lanes on a road this busy and fast does not.

26. The A62 between Oak Road and the Stocks Bank Road is in poor physical condition. The deterioration of the running surfaces and the hazardous street furniture on the shared footway does not encourage active travel.

27. Finally, we have observation we would like to make about the way that this scheme feeds into the Bradley to Brighouse Greenway.

### Good morning

The damage to the environment and infrastructure to Cooper Bridge and Colne Bridge is going to be enormous.

To divert traffic along Leeds Rd to turn right somewhere to Bradley Bar is ridiculous. There are far too many children to consider; parking will be an issue and the roads are not of a good quality to take such an influx of major traffic such as artics and other large vehicles; speeding will be an issue yet again introducing another potential hazard for residents in the area. Some roads are far too narrow for artics or long vehicles for such a potential diversion.

It could be said that the council is trying to find the easiest way out of traffic

Thank you for taking the time to share your views. We will include your response in our analysis of the feedback received and where possible take account of comments made. We will publish further detail at future consultations.

18

congestion in this area rather than spend a decent amount of money on reclaiming some land and widening the current situation - even widening the bridge would be an option. Leave Bradley Bar alone - a few hundred yards closure is not the way to keep traffic moving.

Apart from all this - that is the safety of residents and children in this area - this proposal will ultimately reduce the value of properties in this area. Good people have worked hard to own their homes in this area (even if the council does not agree) they do not deserve to be deprived of their investment.

There is a school within the diversion area, playing fields, play areas - all will have pollution issues with the amount of emissions being spread over a wider area through increased traffic flow. Noise pollution for residents. To divert to side roads to go back and join Bradley Bar at another junction will cause a major increase in both pollutants - emissions and noise - stop start is the quickest to increase these pollutants. This will cause illnesses and put the NHS under even more pressure. It is Kirklees's duty of care to protect its residents not expose them to danger!

Please consider everyone, especially the young people of this area and beyond - they are the future and we need them well.

Kirklees planners should consider the taxpayer. Our council tax is very high at present - no doubt it will go up - someone has to pay always. People are struggling to pay the current rate of council tax. Council tax debt is Kirklees's largest debt because people are struggling to cope.

I realise I am just one of many but I still live with the notion that my opinion is worth listening to.

[redacted]

congestion would to take a branch road off for Leeds Traffic prior to the roundabout, which would cut down on queuing time.

Morning I think one way of reducing

19

[redacted]
Project Coordinator (Compliance)
Together Housing Group
Dear [redacted]

Kirklees Council - A62 Cooper Bridge Highways Scheme: Early Consultation

Thank you for your notification received on the 7 June 2021 in respect of the above consultation.

The Coal Authority records indicate that the line of the route is in an area of recorded and likely unrecorded coal mine workings at shallow depth. There is also a mine entry and its resultant zone of influence within the area identified. For clarity this mine entry is recorded as being adjacent to Leeds Road close to its junction with Bradley Road. We hold no treatment details for this feature and therefore its recorded position may be subject to significant departure.

20

Due to the coal mining legacy which is identified as being present in the areas of some parts of the route indicated it would be advisable to obtain some form of Coal Mining Report, which should provide you with the basic coal mining information held for the site.

Based on the content of this report it may then be necessary to obtain a Coal Mining Risk Assessment, or equivalent report, which should consider the coal mining information and legacy recorded as being present and make an assessment of the risks posed and identify what, if any, remedial measures are required.

I hope this is helpful but please do not hesitate to contact me should you wish to

Our proposed scheme does include additional capacity on the approach to the roundabout to enable any left-turning traffic (on all arms) to flow through the junction without having to use the roundabout itself. This will help to reduce congestion on the approach to the roundabout.

No response provided - will follow up with stakeholder once design progressed.

## A62 to Cooper Bridge Corridor Improvement Scheme public engagement report

|    | discuss this issue further.   |  |
|----|---|--|
|    | Yours sincerely   |  |
|    | [redacted] BA (Hons), DipEH, DipURP,<br>MA, PGCertUD, PGCertSP, MRTPI<br>Development Team Leader (Planning)   |  |
|    |   | Good Afternoon,  |
| 21 | Good afternoon  There are signs around saying have your say on major roadworks for Cooper Bridge.  Well I cannot see where I can make a comment, can you send me the comment link so I can have my say many thanks  regards, [redacted] | Apologies, for the slight delay in responding to your email. Details about the proposed scheme can be found on the below link. Unfortunately the consultation has now closed (yesterday), so the online survey isn't available. I have attached a copy of the survey with the questions asked during the consultation.  If you are able to respond with your comments by email to YourVoice@westyorks-ca.gov.uk before close on Wednesday 21st July we will still be able to take account of your feedback in our analysis.  YourVoice@westyorks-ca.gov.uk  Kind regards |
|    |   | [redacted]   |

# **Appendix C: Questions and answers**

| No. | Question  | Response  |
|-----|---|---|
|     |   | To achieve journey time savings along the A62 corridor we need to increase the capacity of Bradley junction. Due to the built up nature of the area we are unable to physically change the type of junction, but by removing one of the existing movements (the right turn from Cooper Bridge on to Bradley Road), we are able to increase the amount of traffic able to travel straight through the junction on each cycle of the traffic lights.  |
| 1   | Your sub drawing shows not right turn at Bradley jn when approaching from CB to go up Bradley Road. How will this be achieved? where will traffic go to be able to head up Bradley Road                         | To enable this change an additional lane along Leeds Road between Bradley junction and Oak Road is provided along with new traffic signals to facilitate the right turn in to Oak Road. The impacts on Oak Road are partially offset by changing it to a one-way road. Our traffic forecasts show that the traffic along Oak Road is expected to increase by c.110 vehicles in the peak hour which equates to less than two vehicles per minute. Changing Oak Road to a one-way road also helps to move the live lane of traffic further away from the frontages of the properties and the introduction of a new pedestrian/cycle crossing on Bradley Road, together with the removal of the right turn at Bradley provides opportunities for the vehicles to exit Oak Road more easily than the current situation. |
| 2   | What benefits are you wanting to achieve by diverting traffic from a road designed and built for heavy traffic (Leeds Road to Bradley Road), to a road built for light, local traffic (Leeds Road to Oak Road)? | To achieve journey time savings along the A62 corridor we need to increase the capacity of Bradley junction. Due to the built up nature of the area we are unable to physically change the type of junction, but by removing one of the existing movements (the right turn from Cooper Bridge on to Bradley Road), we are able to increase the amount of traffic able to travel straight through the junction on each cycle of the traffic lights.  To enable this change an additional lane along Leeds Road between Bradley junction and Oak Road is provided along with new traffic signals to facilitate the right turn in to Oak Road. The impacts on Oak Road are partially offset by changing it to a one-way road. Our traffic forecasts show that the  |

|    |  | c.110 vehicles in the peak hour which equates to less than two vehicles per minute. Changing Oak Road to a one-way road also helps to move the live lane of traffic further away from the frontages of the properties and the introduction of a new pedestrian/cycle crossing on Bradley Road, together with the removal of the right turn at Bradley provides opportunities for the vehicles to exit Oak Road more easily than the current situation. |
|----|--|--|
|    |  | In 2018 we were considering delivering a high capacity new link road which had the potential to attract traffic from across the wider district. Our current proposals are not likely to attract the same level of rerouting but will still deliver the necessary network capacity improvements.  |
| 3  | An assessment was to be carried out, after a motion was passed by full Council in November'18 re any possible impact on additional traffic using the B6118, and A637 roads due to improvements. A regular "corner-cutting" taken by many | Our appraisal of the scheme has been carried out in accordance with DfT guidance and traffic forecasts have been developed for morning and evening peak hours as well as an average daytime hour for our expected opening year (2026) and, in accordance with guidance, for 2041 which is 15 years later.  |
|    | between the M62 and M1. What did this assessment show?   | Forecast changes in traffic levels along B6118 Liley Lane and A637 Barnsley Road when compared to not having the scheme in place, range from between -1% (-6 vehicles) and 7% (48 vehicles) in 2026. In 2041 this changes to between -1% (-15 vehicles) and 13% (108 vehicles). This largest increase is along Liley Lane, but does not continue onto A637 Barnsley Road which sees a 7% increase (69 vehicles) in the same 2041 peak period.          |
| 4a | How many trees are to be felled in   | At this stage our designs are at an outline stage which means we can't provide a number of trees to be felled at this stage. Our designs have changed significantly since earlier proposals to lessen the tree loss, amongst other factors, and now we will not fell any of the ancient woodland and don't expect to affect the trees on Oak Road.   |
| 70 | this project?  | Once we secure approval to our Outline Business Case we will appoint a designer and undertake our detailed environmental surveys and assessments and develop our detailed replanting strategy. The details of this work will be presented to the public as part of further consultation before the submission of our planning application.   |

| 4b | Thanks for the reply. I know the ancient woodland is now safe as I'm one of the protesters that helped to stop it. I'm still concerned about trees in the area and the nature reserve at Upper/Lower Quarry road. How many roads will have to be widened before you go another way? We need free public transport to get people out of their cars. Real cycle and walking facilities. We need easier access to WYCA as it is ridiculously hard to contact people or address issues. We want to do a deputation to WYCA about their attitude to the climate emergency and trees. Thank you [Redacted] | Our revised scheme doesn't impact the Bradley Quarry Reserve on Upper Quarry Road. Unfortunately we do need to balance finding a solution to the transport issues whilst minimising the environmental impacts, this is assessed on a case by case basis at project level, as previously explained we will seek to offset the loss of any trees and will be able to present more information on this once our designs are further developed.  With regards to your more general issues and Combined Authority you can contact their Climate Emergency team via the following email address Netzero@westyorks-ca.gov.uk. |
|----|--|--|
| 4c | Any loss of trees for a road is wrong. Kirklees council are supposed to be considering the environment in all decisions. There must be a rough estimate you can let me have. Thanks  | Unfortunately, at this early stage of the scheme design we are unable to provide that level of information. We will provide more detail once our design and environmental assessments are completed at a future consultation.  |
| 4d | When such words as offsetting or mitigation are mentioned it makes me very nervous. You can't mitigate or offset mature trees.  Just don't fell them.  | N/A - this is a statement not a question, no response required   |
| 5  | Can you please clarify what happens to traffic which requires to turn right towards the Cooper Bridge Junction at the Bradley Road, Oak Road and Bradley Junction when approaching from Colne Bridge Road.   | Traffic will still be able to turn right from Colne Bridge Road towards Cooper Bridge junction.  |
| 6  | As a resident, living on the stretch of Leeds Road between Oak Road and the new 'Bradley Junction', I would like to understand how the changes will impact on our daily journeys. Please can you explain; 1. How are you proposing that we get to our properties from Bradley Rd? As we wouldn't be able to use Oak Rd. 2. If travelling from Cooper Bridge, how would we get to our properties? As we wouldn't be able to get onto Bradley Road/Oak Road. Which is the  | Vehicles will still be permitted to turn right from Bradley Road onto Leeds Road at the Bradley junction, local residents will then be able to turn around using Brooklands to enable them to use the street parking between Oak Road and Bradley junction.  Likewise vehicles approaching from Cooper Bridge will be able to turn around in Brooklands so they can park in the direction of traffic along Leeds Road. For traffic wishing to access Bradley Road will need to turn around using the Cooper Bridge junction and then access Bradley Road via Oak Road.   |

|   | usual route. 3. When leaving our   |   |
|---|--|---|
|   | property, if we wanted to access<br>Bradley Road, how would we do<br>this? As we will no longer be able<br>to turn right, onto Bradley Road at<br>the new junction.  |   |
|   |  |   |
| 7 | Are you aware of the bottleneck at stocks bank road/A62 junction? The original proposal had much needed improvements to it. Please explain why you think it's ok to not fix the issue?   | As with the previous proposal we are providing two lanes of traffic along the A62 in both directions between the Three Nuns and Cooper Bridge junctions to help provide more capacity, additionally the creation of a dedicated left turn filter lane at Cooper Bridge junction will enable traffic travelling towards Huddersfield to flow more freely through the junction to help reduce congestion in this location. We are also proposing to slightly shorten the bus lane along the A62 on the approach to the Three Nuns junction, which will provide additional capacity for traffic to pass through the junction. These improvements will help to provide additional capacity in this area and help improve the issues at the Stocks Bank Road junction.   |
| 8 | Where can be found your measurements of traffic flows on which this new design is based? Is the intention to redesignate the residential Oak Road as part of the A62 or part of the A6107? What does this scheme do, if anything, for the predominant outbound (towards Cooper Bridge) queues on the A62 Leeds Road? | The traffic flow forecasts for the scheme are derived from the Kirklees Transport Model. This is a model, developed initially in 2015 and updated in 2019. It is based on observations of traffic flows and travel patterns across the Kirklees district. The majority of the data for the model (Traffic Counts and Roadside Interview Surveys) were collected in 2015 with some additional traffic counts around the Cooper Bridge area in 2019 so that the model could be updated in this area and made ready for assessing this scheme. The model takes account of the volume of car and freight trips and the routes used by these trips. The model represents the existing situation and then forecasts into the future, taking account of changes in land use, car ownership etc as well as changes to the highway network.  We do not intend to change the designation of Oak Road as part of the proposals.  There are two key changes which will help to improve journey times for outbound traffic travelling along Leeds Road. Firstly, the removal of the right-hand turn from Cooper Bridge onto Bradley Road allows other arms of the junction (including Leeds Road outbound) to benefit from traffic signals being |

## A62 to Cooper Bridge Corridor Improvement Scheme public engagement report

|    |   | on green for longer, which will help more traffic to pass through the junction on each cycle of the traffic signals. Secondly we are increasing the size of the Cooper Bridge roundabout, providing a dedicated left turn for traffic travelling towards the motorway and widening to three lanes on the approach to the junction all of will create more capacity and allow traffic to travel through the junction more quickly than it does at the moment. |
|----|---|--|
| 9  | The option of Oak Road is too dangerous but a better option would be to introduce traffic lights at Lower Quarry Road to access a contra-flow lane on the other side of the road next to the cause-way to Bradley Road with traffic lights at Upper Quarry Road to allow access back to the normal side of Bradley Road. Traffic coming down Bradley Road to then have a direct lane on to Leeds Road there then would be three lanes past Lower Quarry Road towards Leeds. Traffic then from Leeds or from Bradley Road would not be involved in the main lights at Colne Bridge Road. There is room to achive this. | Unfortunately we're unable to understand the design you are trying to describe, please feel free to submit a sketch to us either by email to yourvoice@westyorks-ca.gov.uk or by post to FREEPOST Consultation Team (WYCA) (no stamp required).  |
| 10 | Will the playing field on Oak Road be used for parking for residents? Will the mature trees be damaged?   | No, we have changed our designs from earlier version to keep street parking on the same side as the residential properties. Our designs are at an early stage of development and subject to further surveys and detailed design, however we do not anticipate any damage to the trees along Oak Road.  |

| 11 | Traffic flowing from Bradley Road onto: a. Leeds Road (left turn). b. Colne Bridge Road (straight across). c. Leeds Road (right turn). You presently have 3 lanes approaching this junction (for appoximatly 100 yards). Why not use lane 1 (near-side) for traffic heading towards Cooper Bridge (increase timings slightly if required). Use lane 2 (middle lane) for traffic heading towards Colne Bridge (road). Use lane 3 (out-side lane) for traffic heading towards Huddersfield That way there is no need to start messing around with traffic coming from Cooper Bridge (Leeds Road) wishing to turn right up Bradley Road. | The lane arrangement for Bradley Road has been derived based on optimum lane usage to provide maximum junction capacity. Removing the right turn into Bradley Road will further improve vehicular capacity, by reallocating the green time that would have been allocated to the right turn to other arms of the junction.  |
|----|---|---|
| 12 | What are the plans for existing limited parking outside the houses nos. 1159, 1161,1163,1165,1167 and 1169 Leeds Road? I don't see them on the draft plan drawings. Will you put in dropped kerbs and allow front gardens to be made into parking spaces in this row? With the Councils plans to refurbish and repair the 1 bed dwellings on Oak Road as well, parking, which is already difficult will likely become even more of an issue. Would appreciate your comments please.   | Thank you for your question, we will review our design in this location to establish if we can accommodate additional parking in this location.   |
| 13 | What steps have been taken to count both pedestrian & cyclist usage in the area to warrant the need for what seems will be such a large outlay for this type of 'traffic'?  | Pedestrian and cycling surveys will be undertaken in the next stage of design to inform our detailed design. However, the scheme aims to cater for future demand, not just current usage of the network and also needs to comply with the latest design standards and guidance as far as practicable. In July 2020 the government published new guidance for the incorporation of cycling facilities and our latest designs are reflective of this. Additionally the West Yorkshire Combined Authority has published its Transport Strategy 2040, which sets out its ambition to significantly increase the number of journeys made by sustainable means, such as walking, cycling and public transport. As such the scheme aims to improve upon the existing facilities to help improve cycling and pedestrian connectivity across the wider area. |

| 14 | How will air quality be improved for the residents of Leeds Road with the addition of a third lane of traffic? Traffics currently flows freely into Huddersfield (I live here and see it each day) Your plans will now have THREE lanes of stationary traffic. (With out a shadow of a doubt there WILL be queues) This is the worst idea in the history of bad ideas. How on earth does this meet your objectives for any of the residents? | The requirement to widen Leeds Road is driven by the need to remove the right-turn movement from Cooper Bridge onto Bradley Road, rather than to change the flow of traffic to Huddersfield on Leeds Road. However, by widening Leeds Road the traffic travelling in to Huddersfield will be moved further away from the frontages of the properties which will help reduce pollution concentrations at those properties. Additionally, the new proposed signals at the junction with Oak Road, which will control the traffic travelling towards Huddersfield will only stop traffic infrequently (to allow traffic in/out of the culde-sac at the junction or for pedestrians/cyclist to cross, so there should be limited times when that lane of traffic will be stationary.  Subject to securing funding to proceed with the scheme we will undertake further environmental assessments as we develop our detailed design and will present these results at our future consultation. |
|----|--|---|
| 15 | How will the removal of mature trees on Leeds Road improve air quality? How will you counteract their removal?   | We have significantly changed our designs to reduce the number of trees needing to be felled and our designs are currently at an outline stage so we will continue to look for opportunities to minimise the impact on trees where possible. However, we are not able to completely avoid tree loss, as we develop our designs we will also prepare our mitigation plans which will detail our replanting proposals that will be adopted to offset the loss of trees. This information will be shared at future consultation events. However, by widening Leeds Road the traffic travelling in to Huddersfield will be moved further away from the frontages of the properties which will help reduce pollution concentrations at those properties.   |
| 16 | How will residents of Leeds Road join to the carriageway into Huddersfield? Will there be a diversion via Cooper bridge? How does this meet your objective of improving travel times?  | Leeds Road residents situated between Bradley junction and Oak Road will need to travel to the Cooper Bridge junction to turn around to travel in towards Huddersfield. Whilst we understand this is a longer journey for those residents the scheme aims to improve journey times along the A62. In 2019 (pre-pandemic) the Annual Average Daily Traffic shows over 22,000 vehicles travel on this section of the A62 each day, with this predicted to increase to more than 27,000 by 2026, therefore whilst there may be slightly longer journeys for a small number of residents the scheme will improve journey times for the majority of road users.  |

| 17 | How do residents of Leeds Road return to their houses from Mirfield? Will they now have to go via Brooklands? How will this affect this highly residential area? How does this improve safety?  | Yes vehicles travelling from Mirfield wishing to park outside the properties on Leeds Road between Bradley junction and Oak Road will need to use Brooklands to turn around. In proportion to the volume of traffic using the wider network the number of vehicles required to make this manoeuvre is relatively small and not expected to have a significant impact on Brooklands in terms of traffic volume or safety.  |
|----|---|---|
| 18 | With the volume of traffic currently going up bradley Road from Cooper Bridge, How are you expecting that volume of traffic to go up oak Road with the amount of residents and business cars parked along there? Isn't this going to cause excessive tail backs from oak Road onto leeds Road especially during peak times? | Our design for Oak Road exceeds the minimum width required for a one-way road in current design standards to cater for the traffic additional traffic, additionally dedicated parking facilities will be created to allow for the street parking. Our designs are currently at an outline stage and we will develop them in more detail as we progress the scheme, we have also undertaken initial traffic assessments, which again will be updated and refreshed as we progress the scheme to inform the design.  However, the removal of the right turn at Bradley junction means there will be significant gaps in the traffic travelling on Bradley Road towards Bradley Bar, which should create ample opportunity for traffic to exit Oak Road and minimise tailbacks onto Leeds Road.      |
| 19 | Is there an intention to prevent the traffic light Grand Prix from the lights at the Bradley junction inbound on Leeds Road by reducing the speed limit to a 30MPH and the introduction of a safety camera?   | At this stage we don't intend to reduce the speed limit on Leeds Road or install a safety camera.  Kirklees install safety cameras at high risk sites, where there is a history of personal injury collisions occurring, where speed has been identified as a causation factor. The aim is to preventing further collisions / injuries occurring. There is currently a criteria in place for assessment of sites, which is undertaken in Highways Safety, and ratified by the West Yorkshire Casualty Prevention Partnership who manage all West Yorkshire safety cameras.  This approach is in line with the Partnership strategy, DfT and Government Guidance, and the criteria can be found: http://www.safetycameraswestyorkshire.co.uk/frequently-asked-questions/camera-equipment-and-site. |
| 20 | are you planning on creating an electric car charging infrastructure for on street parking residents? I can't purchase an electric car because there is no infrastructure at the moment   | Our current plans do not include provision for on street charging points, but this is something we can consider as we develop the scheme.   |

| 21 | Will you be able to turn right into colne bridge road when coming from huddersfield  | Access arrangements onto Colne Bridge Road will remain as they are at the moment, so traffic will need to continue to access Colne Bridge Road via Oak Road and Bradley Road.  |
|----|--|--|
| 22 | If you are planning traffic lights at oak road to enable traffic to turn right from leeds road doesn't this just cancel out the delays you are trying to prevent when currently turning right into bradley road. It's just moving the issue further up leeds road  | The proposed signals at the junction with Leeds Road and Oak Road which will control the traffic travelling towards Huddersfield will only stop traffic infrequently (to allow traffic in/out of the cul-de-sac at the junction or for pedestrians/cyclist to cross) so there would be limited times when the traffic will be stationary.            |
| 23 | When you ask for feedback on your proposed plans back in 2018. I raised the issue of the high volume of traffic that turns left of Leeds road going down to colnebridge backing up onto Leeds road due to the narrow bridges causing a lot stop start traffic waiting for on coming vehicles to give way. How do you plan to over come this problem so the rest of your plan will work successfully.   | Separately to this scheme the Council is working with Network Rail as part of their Transpennine Route Upgrade plans to arrange for this bridge to be replaced with a wider bridge to address this issue. Subject to Network Rail to securing the consents they need, we expect this work to take place in parallel to our scheme being constructed. |
| 24 | Has anybody considered doing away with traffic lights altogether at the Bradley Road / Leeds Road / Colne Bridge Road junction and constructing a round-a-bout instead? No need to widen Bradley Road (beyond 2 (two) lanes towards Leeds & the M62 motorway No need to widen Leeds Road (both directions) beyond 2 (two) lanes, No need to widen Colne Bridge Road beyond 2 (two) lanes, towards Cooper Bridge / Bradley Road / Huddersfield No need to send traffic (from Huddersfield) on a residential Street (Oak Road) past children's & family's recreation area towards Kirkheaton No need to send traffic (from Leeds & the M62 motorway) on a residential Street (Oak Road) past a child & family recreation area up Bradley Road If you do consider a round-a-bout, please don't screw it up by putting traffic lights around it (look at the | Unfortunately, there is insufficient space, due to the built up nature of the area, to accommodate a roundabout of the required size in this location.   |

|     | Fitzwilliam Street / Leeds Road / Gasworks Street junction)  |  |
|-----|--|--|
| 25  | Not one of your responses for any of these questions asked, by myself or any other author, show ANY tangible benefits for any of the local residents on Leeds Road, Oak Road, Bradley Road or Brooklands. How are you meeting ANY of your objectives FULLY for your Kirklees residents?  | As explained in previous answers, our initial environmental assessments forecast an improvement in local air quality in the vicinity you are referring to. Additionally, we will provide improved pedestrian and cycling facilities, with additional crossing facilities and improved signal timings to create a better experience for pedestrians particularly when crossing Bradley junction. We will also improve the Oak Road playground facilities as part of the scheme and create formal parking bays along both Leeds and Oak Road.  The strategic aims of the scheme which are published on consultation page are the outcomes we aim to achieve by delivering the scheme to benefit both the Kirklees district and wider Leeds City Region.  |
| 26a | You are planning on moving free moving traffic that filters right onto Bradley Road from the white cross junction, to a traffic controlled junction further up the road into oak road. This will slow traffic down, increase stationary traffic and seems increasingly unnecessary at solving a proper that clearly isn't there. Oak road residents will have a huge increase in traffic. Leeds Road will have a huge increase in stationary traffic. Residents now have to go either to Cooper bridge to turn round, or through a residential estate. On what realistic mode are your plans built? All your answers are littered with phrases such as "should" or "we don't expect" Is this massive project based on prediction only? | We have assessed the impacts of our proposals in accordance with Department for Transport guidance for appraising transport schemes. We will continue to update our assessments as we progress the design of the scheme and we will publish the results of our final assessments at a future consultation.  Our assessments to date have been undertaken using the Kirklees Transport Model to forecasts the impacts of the scheme. This is a model based on observations of traffic flows and travel patterns across the Kirklees district. The model represents the existing situation and then forecasts into the future, taking account of changes in land use, car ownership etc to enable us to assess future traffic conditions with and without the scheme in place. The results of our initial assessments demonstrate the scheme will deliver journey time savings along this section of the A62 corridor and will offer High Value for Money, in accordance with government guidance. |

|     | What tangible evidence do you have it will improve for anyone? Show us the facts and prove it will work.   |   |
|-----|--|---|
| 26b | Hi Thanks for your response. I understand what 'as is' traffic data is being used, but still don't understand what the 'to be' will look like - are you saying this is what will be published at a final consultation? Do we know when this will be? I understand you points about the local plan, but am still not sure how we ensure these changes are done to improve current situations, not to accept more housing. What does the local plan run to and how does this feed into any future local plans? I can't see any response to my other points: • We often see Stocks Bank Road being used as a cut through - drivers come down Huddersfield Road, see a queue and drive up Coppin Hall onto Stocks Bank. Will anything be done to deter this? • Has consideration been made to the footpaths across Leeds road - at the end of Stocks Bank Road, and also behind the 3 nuns - lots of local people cross this busy road to get to the footpaths. Thanks and regards | Yes we will be updating out traffic assessments as we develop our designs to ensure they reflect the final proposed scheme, once these are completed we will hold further a public consultation and present the results of our assessments. This is expected to be in the second half on 2023, but we will publish details of exact dates and how to take part closer to the time.  The scheme does aim to both improve existing congestion, but also support the economic and housing growth in the area, the current Local Plan covers the period to 2031. As previously explained our modelling forecasts in to the future taking account of, amongst other factors, expected changes to land use, this is informed by the allocations included in the current Local Plan.  The scheme in its current layout provides an additional lane towards Cooper Bridge between the Three nuns junction and Cooper Bridge, when coupled with the left flow link towards Huddersfield at the new Cooper Bridge roundabout this will help traffic travelling from Mirfield/Leeds to flow more smoothly through Cooper Bridge helping to reduce congestion. This should also help to reduce the need for people to rat-run through Stocks Bank, although no improvements are currently proposed on Stocks Bank Road itself. This is something we can consider further as we progress the scheme.  The scheme also includes the provision of new pedestrian and cycle crossings both Huddersfield Road and Leeds Road at the Three Nuns junction, to enable both roads to be crossed. |
| 27a | Please give me the numbers and percentage of traffic travelling east from the direction of the M62 which go to each of the 3 routes which  | Travel patterns do vary depending on the time of day amongst other factors, but presently approximately 37% of traffic from Wakefield Road travels on towards Three Nuns junction at Cooper   |

|             | come off the roundabout, ie toward<br>Huddersfield, Mirfield and Leeds.   | Bridge and the remaining 63% (c. 500 vehicles) turns right towards Huddersfield in the morning peak period. In the evening peak period the split is more equal with approximately 49% existing towards Three Nuns and 51% travelling towards Huddersfield.  |
|-------------|---|---|
| 27b         | 1.The different routes at the 'Three Nuns' corner may be important in planning alternatives to the approach to the roundabout from the west. How does traffic split there, either toward Leeds or to Mirfield?  2. I am told there has been a modification of lanes carrying traffic from the west approaching the roundabout. Could you send me a link to any sketch showing the latest, please?   | A copy of the scheme layout drawing can be found on the Your Voice webpage at https://www.yourvoice.westyorks-ca.gov.uk/cooperbridge, this can be zoomed in show the lane allocation in the area you mention.  Now the public consultation has finished the Q&A facility has closed, comments are being analysed and we will shortly publish a report summarising the feedback received. Our design is also being reviewed to take account of feedback where possible. Subject to securing funding to proceed, a further consultation will be held in 2023 on our final designs and traffic assessments which will give another opportunity to see our proposals and ask questions.       |
| 28          | Why is there a need to stop traffic (particularly local residents) from turning left onto Bradley road from Leeds road?   | As part of our design we need to include improved cycling and pedestrian facilities, this helps to make it safer for those already travelling by these modes, but also encourages increased usage of sustainable modes of transport in future. By banning the left turn we are able to allow cyclists to travel at the same time as the traffic travelling towards Cooper Bridge. Keeping the left turn creates a conflict between vehicles and cyclists which could result in accidents. Additionally, we are able to improve the experience for pedestrians by allowing them to cross the whole of Bradley Road at the junction without being held on traffic islands for long periods. |
| <b>29</b> a | You have not made Oak rd Bradley safe infact with the new layout it is going to become at least twice as bad with congestion and the people on Oak road will on fact have more emissions, noise other pollution s from wagons and other articulated traffic going on a small road. As i am a property owner on Oak road it will be very difficult to park outside my house and dangerous with the amount of traffic that will go on that road. You have not listened to the residents that went to the original meeting and i don't think any of you care | As our designs are developed we will update our transport modelling and undertake further environmental assessments which we will publish as part of our future consultation.  However, our initial assessments have shown that by removing the two-way movements from Oak road, the traffic is kept further away from the frontages of those properties which helps to improve pollution concentrations compared to the current layout. Following feedback from our previous public engagement we have also updated the design to retain parking on the same side of the road as the properties.   |

about us just as long as you lot get your own way as you are definitely not listening to people that live on that road.

As i said you have not listened to the residents because your answer to the situation is unbelievable, you have not grasp what we are saying , there is going to be more traffic going on that road even though it's going on one direction, every mode of transport will be constantly going on Oak road and as i said the noise, the emissions are going to be triple what the are now . As for articulated vehicles they will be going on that road well into the early hours of the morning as they are coming on at 4am and this is now.

With all this it is going to impossible to get across the road to the park because of the amount of traffic which will be 24/7 days a week. The safety of people and children are at risk with this scheme . I would also state that this would also affect the value of everyone's property on the road, Who would like to live on a road with constant traffic and how could we sell our homes now with this decision hanging around our necks!!!, IMPOSSIBLE. You will have seen the Examiner

last week regarding the Article on Oak road and how the residents on the road have not been involved in any decisions or been able to make their views heard because you know what the answer will be !!, And that is a done deal passed by the Kirklees council regardless what the residents say. I am not in agreement with the

Thank you for taking the time to share your views. We will include your response in our analysis of the feedback received and where possible take account of comments made. We will publish further detail at future consultations.

The recent consultation was an initial opportunity for the public, including Oak Road residents, to share their views on our proposals. Now the consultation has closed we are reviewing the comments received and will consider how we can make amendments to our proposals to address issues raised, where possible. We will also continue to engage with local ward members during this period to discuss issues raised by residents and agree how we can communicate any further changes to local residents.

As reiterated in previous answers initial assessments show the changes to Oak Road will improve air quality for the properties along Oak Road, compared to not having the scheme in place. However these assessments will be updated and published at a future consultation subject to the project securing funding to progress its design.

The government has published guidance regarding the compulsory purchase process which also includes compensation mechanisms for those affected by projects, including in cases where properties are affected by the use of a project (in this case the road). You can find the guidance at Compulsory purchase system guidance - GOV.UK (www.gov.uk)

29b

|    | answers to my previous question.   |  |
|----|--|--|
|    | I hope i get a reply back quicker than the first time i contacted you as i am going to get in touch with the Examiner reporter with what you have commented on with your feeble excuse to justify putting a one-way traffic flow on Oak road.  |  |
|    | Very disappointed with your reasons as i said before it's a done   |  |
|    | deal with Kirklees.  |  |
|    |  |  |
|    |  |  |
|    |  |  |
|    |  |  |
|    |  |  |
|    |  |  |
| 30 | What will happen to the businesses on Leeds Road? Will Marstons Chicken shop and the car dealer have to close?   | We have met with the businesses affected by our proposals and will continue to work with them as we develop our designs to minimise the impacts on them.   |
| 31 | There was one opportunity for the public to speak with planners via a YouTube video that took place at 5.30pm one evening. Why haven't there been more chances/times available to do this? You have effectively excluded all commuters and those that work by holding it once at this time. The last time there were planning consultations, the public were allowed to view plans over a much longer period and in person. This could have happened and been a covid safe event - why has it not? | Unfortunately, due to the uncertainty and regularly changing government guidance regarding managing events during the pandemic it has not been possible for us to safely plan and hold face to face events during this consultation. The risk of having to cancel events at short notice due to changing guidance or staff testing positive beforehand would have resulted in the public being unable to access the project team at all. For these reasons an online live streamed event was provided instead, this is consistent with how the council has communicated key messages throughout the pandemic. The event was held after working hours to allow people to view it live, but is available to be viewed afterwards for those who were unable to attend.  A six week period has been provided to allow ample opportunity for the public to access our materials |

|    |  | and ask questions via the website if they were unable to attend the live event. This is consistent with our previous public consultation which was open for seven weeks (an extra week due to it being over the Christmas period).  |
|----|--|---|
| 32 | What are you hoping to find out for a very limited range of questions in the questionnaire? How will this be a true representation when the questions only serve to ask "if things will improve" with your plans. These are very basic questions to a survey with very major implications. What do you hope to find out and how? | The survey will help us to understand the profile of journeys and journey purpose for those who respond to the survey and collate consistent responses to gauge views on the changes proposed for all modes of transport within the scheme extents.  A comments box is provided for anyone who wishes to provide additional feedback.   |
| 33 | You state in the answer to my previous questions that traffic will be moved further away. Please can you clarify the distance it will move from and to and what this difference is?  | Your question doesn't clarify the location you're referring to and at this stage our design is at an outline stage, so exact measurements will be determined in the next stage of design once more detailed site surveys have been undertaken. However, in the case of Leeds Road where we are constructing a third lane which will move the traffic travelling in to Huddersfield away from the property frontages, the new centre line for that lane will be approximately 3.5m further away from the houses on that stretch of road. |
| 34 | Our main goal in every action should be to tackle climate change and reduce emissions of CO2 if we want a future for our planet and for our kids. How do you think that increasing traffic by extending this road will contribute towards this goal?   | Currently, year on year traffic growth is predicted to rise. Our preferred scheme seeks to tackle the issues of today whilst having one eye on the future. The move away from fossil based fuels to more environmental friendly power sources will still require road space. Currently we do not have a enough space in which to accommodate all modes of travel. In the future it is hoped that there will be a switch to more sustainable modes of travel in which case road space reallocation can be considered.                    |
| 35 | Do any of your plans involve the changes to the allotments off Bradley Road?   | No there are no plans to make any changes to the allotments as part of the project.   |

Having been outside and measured the distance that you've stated in your plans when you implement these changes I'm now going to be opening my car door into 40 mph traffic and not into the current cycle lane which is a buffer zone to the traffic. There are only a few cyclists on this route with plenty of opportunity for me and the other residents of Leeds road to get out of our vehicles. Do you think it's a good idea to remove the cycle lane in its current form in the interest of safety of the local residents or are you (clearly) not bothered so long as your plans go through. So far no ones voice has been heard from what I can see as you lot certainly seem to have all the (wrong) answers b

Design standards have changed since the advisory cycle lane was implemented on Leeds Road. If we wish to make any changes to the cycling facilities on this stretch of road we will need to comply with latest standards, ideally providing segregated cycling facilities where possible. When we engaged with the public in 2018 we showed a revised design with the cycle lane remaining on the same side as the properties between the footway and parking area, which complies with current standards. Feedback received at that time from some residents reflected they didn't want to cross a cycle lane to access their vehicles. For that reason the latest designs have changed to show a two way segregated cycle lane on the opposite side of the road. We are unable to provide a segregated facility on the outside of the parking area and the scheme aims to provide safer cycling facilities where possible to encourage use of sustainable modes of transport.

The measurements presented at this stage are indicative, however our proposals comply with street parking facilities provided nationally and in this case provide a wider parking area than the minimum standards.

The consultation which closed on the 18th July was an opportunity for people to share their views with us. We will now review the feedback received to take account of those views where possible, we will consider the points you have raised as part of that work.

36

## **Appendix D: Paper survey**

### Major Road Improvements: A62 to Cooper Bridge Corridor Improvement Scheme

We are developing a scheme to reduce congestion and support local growth in the Cooper Bridge area. We have considered a number of potential solutions, taking into account current levels of congestion and future traffic increases from expected growth and potential new developments in the area.

We propose to make a series of changes to the existing roads around the Bradley and Cooper Bridge area. We want to know what you think of our proposals to help us understand the views and thoughts of local residents, business owners and road users. Before you complete this survey, it is important that you view our proposals by visiting:

### www.yourvoice.westyorks-ca.gov.uk/CooperBridge.

These forms will be collected by the West Yorkshire Combined Authority and processed on behalf of Kirklees Metropolitan District Council in accordance with the Data Protection Act 2018. The data collected will be held only for the duration of the consultation phase of the project. Please view our privacy notice on the last page.

| Q1. Before the COVID-19 pandemic how often did you travel through the Cooper Bridge area?     |                     |  |   |  |  |  |
|---|---------------------|--|---|--|--|--|
| (Choose any one option)   |                     |  |   |  |  |  |
| 5 or more days a week   | 1 day a week        | ☐ At least once a year                 |   |  |  |  |
| 3 or 4 days a week  | ☐ At least once a f | fortnight    Not used in the last year |   |  |  |  |
| ☐ 2 days a week   | ☐ At least once a   | month                                  |   |  |  |  |
| Q2. When you travelled through the Cooper Bridge area, what was your usual mode of transport? |                     |  |   |  |  |  |
| (Choose up to three)  |                     |  |   |  |  |  |
| ☐ Car driver  | ☐ Bus               | ☐ Walking                              |   |  |  |  |
| □ Car passenger   | ☐ Motorcycle        | ☐ Something else                       |   |  |  |  |
| □ Taxi  | ☐ Bicycle           |  | _ |  |  |  |
| If something else, please state:  |                     |  |   |  |  |  |
| O2 Since the start of the COVI  | D 10 nandomic ha    | ve your travel patterns changed?       |   |  |  |  |
| Yes   | □ No                | ve your traver patterns changeu?       |   |  |  |  |
| □ res   | □ NO                |  |   |  |  |  |
| If yes, please explain your answe   | er:                 |  |   |  |  |  |
|   |                     |  |   |  |  |  |
|   |                     |  |   |  |  |  |
|   |                     |  |   |  |  |  |
|   |                     |  |   |  |  |  |
| Q4. What is your main reason for travelling through the Cooper Bridge area?                   |                     |  |   |  |  |  |
| (Choose any one option)   |                     |  |   |  |  |  |
| ☐ I am resident in the surrounding area ☐ Visiting leisure facilities/activities              |                     |  |   |  |  |  |
| ☐ Work / work related (commut   |                     | ☐ Visiting health facilities           |   |  |  |  |
| □ School / training / education   |                     | ☐ Visiting friends/family              |   |  |  |  |
| □ Going shopping  |                     | ☐ Something else                       |   |  |  |  |
| If something else, please state:  |                     |  |   |  |  |  |

| Q5. Please rate the existing conditions for the following:   |                     |          |               |            |             |                     |
|--|---------------------|----------|---------------|------------|-------------|---------------------|
| Cars   | ☐ Excellent         | ☐ Good   | □ Neutral     | □ Poor     | ☐ Very poor | ☐ Don't know        |
| Pedestrians  | ☐ Excellent         | ☐ Good   | ☐ Neutral     | □ Poor     | ☐ Very poor | ☐ Don't know        |
| Cyclists   | ☐ Excellent         | ☐ Good   | □ Neutral     | □ Poor     | ☐ Very poor | ☐ Don't know        |
|  |                     |          |               |            |             |                     |
| We expect the  |                     |          |               |            |             |                     |
| <ul> <li>Relieve congestion and improve journey times and reliability.</li> <li>Improve road safety.</li> <li>Improve pedestrian and cyclist facilities to encourage use.</li> <li>Support the improvement of air quality.</li> <li>Support economic growth.</li> <li>Support housing growth.</li> </ul>   |                     |          |               |            |             |                     |
| Q6. Please rate  | the proposed        | improven | nents for the | following: |             |                     |
| Cars   | ☐ Excellent         | ☐ Good   | □ Neutral     | □ Poor     | ☐ Very poor | ☐ Don't know        |
| Pedestrians  | ☐ Excellent         | ☐ Good   | □ Neutral     | □ Poor     | ☐ Very poor | ☐ Don't know        |
| Cyclists   | ☐ Excellent         | ☐ Good   | □ Neutral     | □ Poor     | ☐ Very poor | ☐ Don't know        |
| About you: Thank you for taking the time to provide your feedback. The following questions are optional but will go a long way towards helping us better understand the opinions of different people. All information will be handled and dealt with in line with the Data Protection Act 2018, as detailed in our privacy notice (at the end of the survey).  Do you identify as: |                     |          |               |            |             |                     |
| ☐ Male   | ☐ Fer               | nale     | ale           |            | ☐ Pref      | er not to say       |
| Which age cate  15 and under 1   | egory do you fa<br> |          | 10-49 50-5    | 9 60-69    | 70-79 80+   | ☐ Prefer not to say |
| Are your day-to-day activities limited because of a health problem or disability which has lasted, or is expected to last, at least 12 months?  No Yes, limited a little Yes, limited a lot Prefer not to say  What is your postcode:  |                     |          |               |            |             |                     |
| How did you hear about this engagement exercise? (e.g. Local Ward Councillor / poster / press release / social media / website / real-time display / electronic road signs etc )   |                     |          |               |            |             |                     |

Thank you for taking the time to provide your feedback.

Return completed forms in an envelope to: Freepost Consultation Team (WYCA) and include additional sheets if necessary



### **Find out more**

westyorks-ca.gov.uk

## **West Yorkshire Combined Authority**

Wellington House 40-50 Wellington Street Leeds LS1 2DE

All information correct at time of writing.